

# **PONDERA COUNTY GROWTH POLICY** 2024





ponderacountymontana.org (406) 271-4000 (1) 20 4th Avenue SW, Conrad, MT 59425

#### PONDERA COUNTY RESOLUTION #38 – 2023/24

#### A RESOLUTION TO ADOPT THE 2024 PONDERA COUNTY GROWTH POLICY

WHEREAS, the Pondera County Planning Board has prepared a Growth Policy for the County; and

WHEREAS, the Pondera County Planning Board did conduct public hearings of the Growth Policy on April 13, 2023 and May 15, 2024; and

WHEREAS, comments received were considered by the Pondera County Planning Board and addressed in the final version of the document; and

WHEREAS, after considering the discussion from the public hearings, the Pondera County Planning Board recommended the Board of County Commissioners of Pondera County, Montana to adopt the Pondera County Growth Policy and to pursue the goals, objectives, and policies therein.

NOW THEREFORE BE IT RESOLVED, by the Board of County Commissioners of Pondera County, Montana to pass a Resolution to adopt the Pondera County Growth Policy, and to pursue the goals, objectives, and policies therein.

ADOPTED this 24<sup>th</sup> day of April, 2024 as moved by Commissioner Kuka, seconded by Commissioner Drishinski, and passed on a 3-0 vote of the board. Effective on passage and approval

BOARD OF COUNTY COMMISSIONERS Pondera County, Montana

Morren, Chairman

Kody L. Farkel

Thomas A Kuka, Mémber

Zane Drishinski, Member

## **Table of Contents**

1. Purpose and Scope	1
2. County Background	4
3. Population	7
4. Land Use	11
5. Housing	19
6. Economic Development	25
7. Local Services	31
8. Public Facilities	39
9. Natural Resources	<b>46</b>
10. Recreational Access	54
11. Coordination with Local Jurisdictions and Agencies	56
12. Implementation Plan	<b>58</b>
13. Works Cited	74

## Appendices

Appendix A: Growth Policy Fact Sheet Appendix B: Public Outreach Appendix C: Existing Planning Documents



## 1. Purpose and Scope

#### 1.1.Purpose

A Growth Policy is a community's growth and development plan that evaluates existing community conditions and sets goals and future visions for housing, land use, economic development, local services, public safety, natural resources, transportation, and other unique characteristics and features of the community. A Growth Policy is not a regulation or ordinance, but it serves as the legal basis for enacting them.

The 2023 Pondera County Growth Policy is an update to the existing 2011 Growth Policy, providing vision for the County that indicates how it wants to develop and make public investments over the next 20 years. It provides the long-range focus to help decision-makers set priorities and evaluate whether development proposals are consistent with this vision. It is a tool to coordinate with other government agencies and to communicate to citizens and developers the vision of the community. The Plan provides the framework for regulatory updates, land use decisions, and public investments and will be an invaluable resource for the County.

#### 1.2. Geographic Scope

The Pondera County Growth Policy is the responsibility of the Pondera County / City of Conrad Growth Policy Steering Committee and takes into consideration all areas of the County, including the incorporated City of Conrad and the Towns of Brady, Dupuyer, Heart Butte, and Valier and the lands within the boundary of the Blackfeet Reservation that are owned in fee.

#### 1.3. Authority

In accordance with Mont. Code Ann. § 76-1-601 through § 76-1-606 (2021), the Pondera County Commissioners have authorized the Pondera County / City of Conrad Growth Policy Steering Committee to develop a County Growth Policy to address the most critical issues facing the County. The requirements outlined in these statutes constitute the contents of this Growth Policy.

### 1.4. Planning in Pondera County

The Pondera County Planning Board is responsible for land use planning in Pondera County. Bylaws instituted by the Board in 2002 state that the Board's purpose is to:

- Assist local units of government make adequate provisions for utilities, streets, roads, highways, conveniences, public health, safety, and general welfare.
- Recognize the need of agriculture, agriculture related industry, and industry and business.
- · Conserve, stabilize, and protect the value of property.
- Encourage the proper use of land.
- Provide healthy surroundings for family life in rural and residential areas.
- Foster a plan in which the growth of the area will be commensurate with and promote the efficient and economical use of public funds.

The board serves in an advisory capacity to presently established boards and officials. County Commissioners appoint one official member of the governing board of a conservation district or state cooperative grazing district if officers of either reside in Pondera County. They also appoint at least four citizen members who do not hold other offices in County Government. One member of the Commission MAY be an official member of the Board. Current members of the Planning Board are listed on the county's website at <a href="https://www.ponderacountymontana.org/planning-board">https://www.ponderacountymontana.org/planning-board</a>.

Responsibilities of the Planning Board include development and administration of Pondera County's Subdivision Regulations, Hazard Mitigation Plan, enforcement of Floodplain Regulations, and overall land use management for the County in accordance with the Growth Policy. Responsibilities also include facilitating communication between the landowners/developers and a private consultant who provides review of certificates of survey prior to filing with the County Clerk and Recorder. This review is intended to identify any clerical errors and omissions and to ensure exempt divisions of land are compliant with the provisions outlined in the Montana Subdivision and Planning Act.

Subdivision regulations currently in place in Pondera County were adopted in 2016 and comply with the Montana Subdivision and Platting Act. Full copies of the regulations can be obtained from the Pondera Clerk & Recorder. The Regulations include general procedures for subdivision of property, review and approval procedures, exemptions from subdivision review, and design and improvement standards. Regulations also address spaces for recreational camping vehicles or mobile homes, planned unit developments, condominiums, and cluster development. Administrative provisions such as variances, amendments to regulations, enforcement, and violations and penalties are also described in the document. Future updates to the Pondera County Subdivision Regulations will be needed to address changes made by legislation since 2016. An update following the 2023 Montana legislative session is planned.

Communities within Pondera County, including Conrad and Valier, have established their own Growth Policies. The City of Conrad is undertaking an update of their policy in collaboration with the County's effort to update their Growth Policy. The Town of Valier recently completed a Growth Policy encompassing their town limits. This Growth Policy update will seek to coordinate with those individual policies.

Pondera County is an active member of the Sweetgrass Development Corporation (SDC). Their association with that organization provides planning benefits for the County that are otherwise difficult for smaller communities to develop on their own with limited budgets and staff. Participating in developing the Community Economic Development Strategy (CEDS) for the region, which is updated every five years, provides opportunity for Pondera County residents to provide input on monitoring and evaluating long term economic goals and strategies for the region. This type of region-wide planning highlights capital improvements necessary for the area to provide opportunity for the economic well-being of the communities within the planning area.

#### 1.5. Public Involvement

The Growth Policy Steering Committee established a public involvement plan for development of the Growth Policy that included a variety of means for public education and input. Each member of the Committee was responsible for informing their local governments and residents in their representative areas about the development of the Growth Policy.

The plan included the creation of a project website with links from Pondera County and other community social media sites where Growth Policy work session dates and times, and updated Policy drafts were posted. The website provided contact information for making comments on the progress of the document and requested that all respondents provide their names and addresses.

A public meeting was held on April 13, 2023, to educate the public on the Growth Policy development process and allow comment during a visioning process that included opportunity for comment on each element of the planned Growth Policy document. A final public meeting was also held on ??? to take comments on the final draft of the document.

Press releases were used to inform the public about the progress of the document and announce public meeting opportunities.

Thank you to the following groups and organizations for participating in outreach regarding the content of the Growth Policy:

- Sweetgrass Development Corporation
- Pondera County
- U.S. Department of Agriculture (USDA)
- Natural Resources Conservation Service (NRCS)

#### **1.6. Document Organization**

The Pondera County Growth Policy is organized in a manner that highlights the required elements of § 76-1-601 through 76-1-606, MCA. Each section provides current information about the element as it relates to the existing conditions of Pondera County, the incorporated City of Conrad, and the individual Towns of Brady, Dupuyer, Heart Butte, and Valier, followed by projections that may affect the future of the County and associated communities. Goals and Objectives developed through the Planning Board's study of each issue, including public input, are also included in each section.

An implementation plan that considers each goal and objective developed is presented at the end of the document. The plan also sets a timeframe for accomplishment. For future tracking, additional columns are added for regulations used in implementation, funding sources, and dates completed.

## 2. County Background

Pondera County is located along the eastern front of the Rocky Mountains, stretching east to vast rolling prairies, creating a diverse terrain. The county contains a section of the Rocky Mountain Range of the Helena-Lewis & Clark National Forest, as well as portions of the Blackfeet Indian Reservation.

Fort Conrad was constructed in 1875 and became a crucial trading post and stopping point along the Whoop Up Trail, which provided a 230-mile trade route between southern Alberta, Canada and Fort Benton, Montana. Fort Conrad was also used by the Blackfeet Indians for trading items such as furs, food, clothing, and ammunition (Conrad Museum, 2012). The Whoop Up Trail was responsible for transporting a wide range of freight from the Missouri River in Fort Benton, Montana to Canada, including tobacco, flour, sugar, tea, hides and pelts, and alcohol (Keenan, 2017). In the early 1870s, the first settlers in Pondera County are believed to have been cattle ranchers near what is now the Town of Dupuyer (Pondera History Association, 1973).

Pondera County was formed in 1919 from portions of land that were a part of both Teton County and Chouteau County, Montana. Conrad was identified as the permanent county seat in 1920 and is located in the original location of Fort Conrad (Pondera History Association, 1973).

The County has a resilient agricultural heritage and is part of the Montana region known as the Golden Triangle because of the amount of wheat grown in the area (Central Montana, 2023). Other crops produced include barley, lentils, hay, and oilseed. To improve crop production, the Valier Land and Water Company, which began in 1898, introduced an irrigation canal system to provide water to approximately 6,000 acres of hay meadow. Subsequently, due to the introduction of the Carey Act of 1894, which allowed private companies to construct irrigation systems in the western United States and sell the water for profit, two additional irrigation companies were formed, which further improved crop production within the region (Pondera History Association, 1973).

Today, there are two incorporated cities/towns within the County – Conrad and Valier. Other small communities in the county include Dupuyer, Heart Butte, and Brady. These unincorporated communities originated as centers for agricultural operations and railroad shipping points.

## **Historical Background**

The following is a brief timeline of major events that have taken place in Pondera County and is in no way intended to be a complete history of the County.

Date	Event
1700s	Tribes of the Blackfoot Confederacy – Piegan, Bloods, and Siksika (Blackfeet) – claimed the area known today in Montana as the Hi-Line, including Pondera County.
1700s	The Old North Trail, which ran roughly parallel to U.S. Highway 89, was a trail of conquest that Confederacy Indians used to travel as far north as Calgary, Alberta and as far south as New Mexico
1806	Meriwether Lewis and his men traveled up the Marias and Missouri Rivers on their way back from the coast.
1835	U.S. Government sent exploring parties to determine a practical railroad route.
1837	Smallpox epidemic killed 6,000 Blackfeet, which was approximately two-thirds of the population.

1855	Treaty with the Blackfeet Nation signed. Boundaries of the reservation were eventually pushed back from the Musselshell River to the Sun River, and then to Birch Creek and the Marias River.
1868	Brothers Charles E. and William G. Conrad began building a business empire. Working as clerks for I.G. Baker, owner of multiple trading companies, the brothers eventually became partners with Baker. In 1874, they bought the company. They were involved in overland trade, banking, ranching, mining, and real estate, and ended up owning much of the land that is known as Pondera County.
1874	Charlie Thomas and Joe Kipp took up a ranch near present-day Dupuyer and started raising cattle.
1875	Fort Conrad was established by Charles E. Conrad. The Fort was located along the Whoop Up Trail, carrying goods between Fort Benton and Fort Conrad until 1892.
1877	Town of Dupuyer was established.
1886	Brothers William G. and Charles E. Conrad purchased 11 sections of land and began building what would become the Conrad Investment Company holdings of more than 312 sections (200,000 acres) by 1898. The land was named the Seven Block Ranch and eventually ran 10,000 head of cattle. They started the irrigation projects that would become the Pondera County Canal and Reservoir Company.
1888	Townsite of Dupuyer was platted.
1889	Old Pondera town was located approximately one mile from present-day Conrad, and had one store, one rooming house, two saloons, a section house, a schoolhouse, and a water tank.
1890	Great Falls and Canada Railroad made its first trip from Great Falls to Lethbridge, Canada.
1901	Great Falls and Canada Railroad was sold to the Great Northern Railroad and new tracks were constructed through present-day Conrad.
1902	The 620-acre town site of Conrad was laid out, and the buildings from Old Pondera were moved to Conrad. Conrad was named after William G. Conrad.
1904	The first school was built in Conrad.
1908-1909	The Cargill family from Wisconsin purchased the Seven Block Ranch, including the initial irrigation system of the Pondera County Canal and Reservoir Company. W.S. Cargill and other investors developed the irrigation project that included Lake Frances.
1909	Valier Townsite Company was established, and the Town of Valier was laid out to accommodate 3,000 people. Within 5 months, 600 individuals lived in Valier.
1909	Conrad was incorporated September 24, 1909.
1912	Valier Library was constructed.
1916	Conrad grew to a population of 1,500 individuals.

1919	Pondera County was established.
1925	Conrad Library was established.
1948	Pondera County Canal and Reservoir Company was completed and consisted of two storage reservoirs and 360 miles of canal and lateral ditches.
1950	Conrad High School was completed.

## Conrad

In the early 1900s, the newly created Great Northern Railroad installed tracks throughout the region, locating them nearly one mile west of the existing town of Pondera. Brothers W.G. and Charles E. Conrad, local cattlemen who arrived from Virginia after the Civil War, donated 602 acres of land near the newly built railroad for the purpose of creating a new town site (Borgen, 1995). The buildings that comprised the town of Pondera were moved to this new location, and Conrad was born (Pondera History Association, 1973). The town grew quickly due to the importance of the railroad and became incorporated in 1909.

## Valier

The land on which Valier lies was originally located within the land of the Blackfoot Confederacy, which was comprised of the Piegan, Bloods, and Siksika (Blackfeet). In the late 1800s, the Conrad brothers began purchasing land to develop the Seven Block Ranch, which would eventually run thousands of head of cattle. When this property was sold to the Cargill family in 1908, the family and their investors created the irrigation system which resulted in the creation of Lake Frances ( (Valier Book Company, 1981). The Town of Valier was created in 1909 and was planned for a population of 3,000 residents. The Town was incorporated in 1910, nine years prior to the creation of Pondera County.

## 3. Population

## 3.1. Demographics

Pondera County's total population, according to the Population and Housing Unit Estimates Program, U.S. Census Bureau, was estimated at 6,078 in 2022, showing a small decrease in population over a 10-year period beginning in 2012. In addition, between 2000 and 2022, the county's population declined by 306 people, or approximately 4.8% (Montana Department of Commerce, 2022).

The long-term decline in population is likely related to a general decline in the birth rate as families are choosing to have fewer children, and farms and ranches are getting larger and turning to automation to reduce the cost or need of laborers. Outside of agriculture, local retail, and some large employers (i.e., Pondera Medical Center), there is very little opportunity for employment in other industries, like manufacturing, that might provide higher wage jobs. Agricultural operations are struggling to find and maintain employees due to wage competition in urban areas.

The decline in population may also be attributed to the difficulty in keeping and attracting young families to the area. This is evident in the age distribution of the existing population over time, where older individuals are not leaving the area, but childbearing individuals are moving away. As discussed further in this section, it does appear that there may be an upturn in the number of younger individuals returning to or moving to the area.

A more recent upturn in population numbers can be attributed to the diversification of the county's economy. Job growth has been identified in retail trade, arts, entertainment, and recreation, and public administration. It may also be related to the attraction of a rural lifestyle during and following the COVID-19 pandemic that was at its peak in 2020 and 2021. Telecommuters, retirees, or previous residents of rural communities were known to find refuge in small communities to escape the more highly populated and restricted areas of the United States.

*Table 3.1 Pondera County Population* (Montana Department of Commerce, 2022)

2012	2013	2014	2015	2016	2017	2018	2019	2020	2021
6,152	6,218	6,140	6,024	5,954	5,936	5,858	5,879	6,018	6,078

Population totals for the City of Conrad and the Town of Valier are shown in Table 3.2, along with a calculation of population for rural and unincorporated communities.

Table 3.2 Pondera County Consolidated Towns Population (N	Montana Department of Commerce,
2022)	-

Community	2022 population	2010 population	% change
Conrad	2,387	2,583	-7.5%
Valier	545	510	+6.9%
Dupuyer (unincorporated)	93*	86	+8.1%
Heart Butte (unincorporated)	621*	582	+6.7%
Total Population of Towns	3,646	3,761	-3.1%
Total County Population	6,078	6,161	-1.3%
Rural and Unincorporated Communities	2,432	2,400	+1.3%

\*Population numbers for Dupuyer and Heart Butte are based on the 2020 Census for 2021.

While the Town of Valier has experienced slight growth since 2010, the City of Conrad has seen a decline in population. The increase of population in rural areas of Pondera County, compared to the population decrease in towns, suggests that residents may be moving from the incorporated communities to more rural communities. The Headwaters Economics Demographic Profile of the County indicates the median age in Conrad declined between 2010 and 2020 but increased in Valier (see Table 3.3).

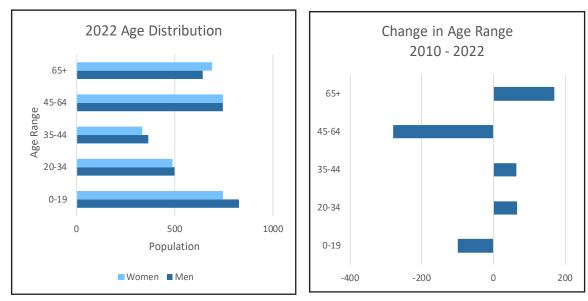
The largest increase in population over the last 10 years has occurred in the unincorporated communities in Pondera County. While some of this may be attributed to the recent return of individuals to their family farms or ranches, it is more likely that the lack of land use regulation in the County is more attractive to builders and developers. City/Town zoning and other land use regulations may be causing migration away from development within the incorporated towns.

Table 3.3 Median Age and Age Distribution by City/Town (Headwaters Economics, 2023)

Community	Median Age 2010/2020	Under 18	18-34	35-44	45-64	65+
Conrad	42.6/40.0	26.5%	15.5%	11.2%	23.7%	23.1%
Valier	43.3/50.9	24.1%	14.3%	12.3%	30.2%	19.1%

The county as a whole has experienced a slight decline in population from 2010 to 2021, particularly in the age range of under 18 and 45 to 64-year-olds. The overall population decrease was predicted in the 2011 Pondera County Growth Policy.





## 3.2. Projections

The Montana Census and Economic Information Center (CEIC) projects that Pondera County's population will steadily decline over the next 20 years (2020-2040) to approximately 5,308 (Montana Department of Commerce, 2020). Although the projection shows a small growth increase between 2040-2050, overall, the steady population trend is expected to continue through 2060.

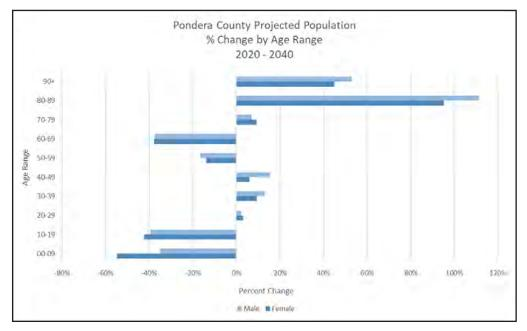
#### Table 3.4 Pondera County Projected Population

Year	2020	2030	2040	2050	2060
Population	5,786	5,310	5,308	5,363	5,258

Factors leading to a steadily declining population in the county can be attributed to larger communities that are luring individuals out of rural areas. Larger communities are able to offer benefits such as increased job opportunities, more healthcare options, or better access to broadband.

The 20-year trend from 2020 to 2040 shows the largest growth projection in the age group 80-89, and the largest decline in the age group 0-9. Implications for this trend are a need for additional senior programs, as well as increased medical services and assisted living facilities.

## *Figure 3.2 Population Change by Age and Gender in Pondera County* (Montana Department of Commerce, 2020)



## **3.3. Population Goals and Objectives**

Goal 3.1				
Sustainable population growth that provides a base to support business and schools at a rate that local government can maintain.				
Objectives Actions				
Retain current levels	Planning board to coordinate with public infrastructure policies and procedures to support development growth.			
of population and plan for 1% to 2% annual growth.	County leaders to support efforts by the Chambers of Commerce and other entities to market quality-of-life factors to attract new residents.			

## Goal 3.2

Identify areas in Pondera County that are desirable for growth and target capital improvements for these areas.

Objectives	Actions
Encourage high-density in-fill multi-family	Planning board ensures that the County Subdivision Regulations allow high-density in-fill and multi-family developments.
developments in and near town centers and cities to prevent urban sprawl and preserve	Incorporated cities and towns utilize Subdivision and Zoning Regulations to encourage high-density in-fill and multi-family developments.
open space and agricultural land.	Cities and towns seek to provide adequate infrastructure (water, sewer, storm) in areas suitable for growth. This may include acquisition of funding for projects.
Goal 3.3	
Provide the means to ma represent the future of the	aintain the current population and attract new residents that ne community.
Objectives	Actions
Maintain and improve infrastructure and services that support	Support housing development and upgrades that provide accessible and attractive housing options for seniors utilizing funding from sources that may include CDBG, HOME, Rural Development.
older adults or retirees and allow them to remain in the community.	Work with SEDC to encourage business and services for older adults (i.e., healthcare, and social centers). Utilize funding from sources that may include CDBG and Rural Development.
Improve services and	Local government, Chambers of Commerce and other community organizations to actively engage young adults in community leadership positions, i.e. Leadership Conrad.
infrastructure that encourage young adults and families to remain in or relocate to	Work with local agencies to identify the needs of young families and identify potential service gaps (social services, health care, etc.).
the area.	Local government to work with local agencies (youth groups and schools) to promote activities and entertainment for youth.
Design facilities and services to accommodate people of all ages and abilities.	Local government to support ADA access to facilities and services, including seeking funding from programs that assist with accessibility (MDT TA, CDBG, Housing Rehab, CDBG Public Facilities).

## 4. Land Use

## 4.1. Land Description

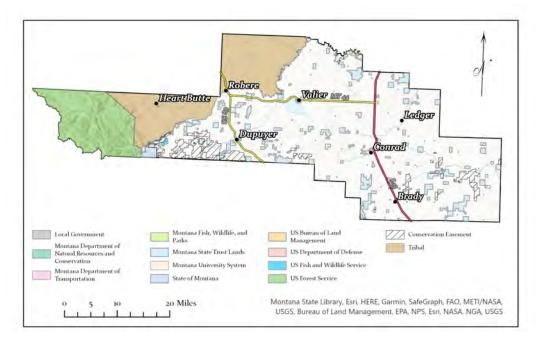
Pondera County is in the northwest part of Central Montana, situated between the eastern slopes of the Rocky Mountain Front and on the edge of the Northern Great Plains. The western portion of the county falls within the Helena - Lewis and Clark National Forest, home to majestic mountain peaks with elevations up to 9,000 feet. Predominant waterways within the county include Birch Creek, Two Medicine River, and the Marias River, all generally flowing east from the Rocky Mountain Front. Cropland and rangeland make up a greater part of the landscape through the central and eastern parts of the county, as agriculture is a key contributor to the local economy. See Chapter 6, Economic Development, for additional information on Pondera County economics.

#### 4.2. Existing Land Use

Pondera County contains approximately 1,049,832 acres, or approximately 1,640 square miles, with 66% being privately owned and 16% being owned by a Federal, State, County, or Local Government agency, as seen in Table 4.1 (Montana Natural Heritage Program, 2023).

#### Table 4.1 Pondera County Land Ownership (Montana Natural Heritage Program, 2023)

Location	Acres	Percentage of Total
Pondera County	1,049,832	
Private Lands	689,652	65.7%
Tribal Lands	162,961	15.5%
Federal Lands	109,334	10.4%
Forest Service	107,346	10.2%
U.S. Bureau of Land Management	1,145	0.1%
U.S. Fish and Wildlife	640	<0.1%
U.S. Department of Defense	203	< 0.1%
State Lands	57,993	5.5%
State Trust Lands	56,581	5.4%
Montana Fish, Wildlife and Parks	1,295	1.2%
State of Montana	38	< 0.1%
MT Department of Transportation	19	< 0.1%
Local Government	958	< 0.1%
Conservation Easements	28,672	2.7%



## Figure 4.1 Pondera County Land Ownership (Montana State Library, 2023)

Conservation easements make up 2.8% of the land within Pondera County. Conservation easements can be held by private or public entities, such as those listed in Table 4.2. Lands placed into conservation easements allow the current landowner to maintain ownership while the land is managed with an importance on conservation of agricultural and wildlife habitat. Conservation easements are a way to protect land from certain types of development and are perpetual with the land.

#### Table 4.2 Conservation Easements in Pondera County (Montana Natural Heritage Program, 2023)

Easement Holder	2022
	Acres
The Nature Conservancy	12,889
U.S. Fish and Wildlife Service	9,514
Montana Department of Transportation	100
Rocky Mountain Elk Foundation	484
Montana Land Reliance	5,685

As of 2017, according to the U.S. Department of Agriculture's Census of Agriculture, a total of 804,578 acres, or 76.7% of land in Pondera County is used for agricultural purposes. This does not include Federal or State lands. Approximately 69% of agricultural land is used for cropland, such as wheat, barley, and hay, and 30% of agricultural land is pastureland for livestock. Both the total number of lands in agriculture and the number of farms/ranches declined from 2012 to 2017, as seen in Table 4.3.

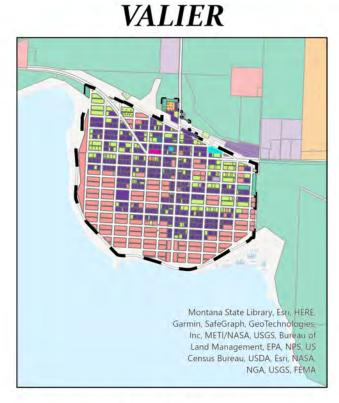
	2002	2007	2012	2017	2022
Number of Farms	520	542	505	486	435
Average Size (acres)	1,731	1,743	1,894	1,656	1,716
Total Land in Farms (acres)	900,107	944,486	956,635	804,578	746,528

The reduction in total land in farms may be attributed to land taken out of farm production or vacant land that was deemed agriculture but has since been developed. Since January of 2022, 20 Exempt Divisions of land have been requested and/or approved in Pondera County. An Exempt Division provides that certain divisions of land, which would otherwise constitute subdivisions, are exempt from local subdivision review. Examples of an Exempt Division are a gift or sale to a member of the immediate family or relocation of common boundary.

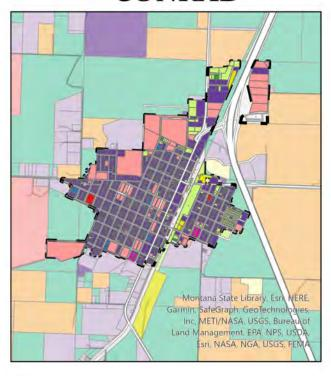
Since most of the land use in Pondera County is either agricultural or Forest Service land, urbanized areas consist of a small percentage within the county. Conrad is the only incorporated city in the county and is the county seat. Valier is the only incorporated town, and two unincorporated towns, Dupuyer and Heart Butte, are in Pondera County.

Property type is a classification used by Montana's Department of Revenue to determine the type of property for tax purposes. This classification is used to display land use patterns within incorporated areas of Pondera County, which are shown in Figure 4.2. The most predominant property type found within the incorporated areas is shown to be Improved Property-Urban.

## Figure 4.2 Land Use within Incorporated Areas of Pondera County



## CONRAD



## Legend

**Property Type** APT\_U - Apartment Urban CA - Centrally Assessed CN - Centrally Assessed Non-Valued Property **EP** - Exempt Property EP\_PART - Partial **Exempt Property** FARM\_R - Farmstead -Rural **GRAVEL** - Gravel Pit IMP\_R - Improved Property - Rural IMP\_U - Improved Property - Urban IR - Industrial Rural IU - Industrial Urban LEASE R - On Leased Land - Rural LEASE\_U - On Leased Land - Urban OIL\_IMP - Oilfield Improvements **RV\_MOB PARK - COML** TP - Tribal Property VAC\_R - Vacant Land -Rural VAC\_U - Vacant Land -Urban

Geographically, Conrad is the largest community in Pondera County at approximately 807 acres. The city center, along the Interstate 15 business loop, hosts primarily industrial and commercial businesses with a small mix of older residential homes. Single-family homes are primarily located west of the city's main transportation corridor. According to the Montana Cadastral Owner Parcels data, 12.3% of the land area in Conrad is classified as Vacant Land. Conrad is currently updating their Growth Policy and has existing subdivision and zoning ordinances used for consideration of land use growth for the community. Land limiting constraints in Conrad are primarily due to zoning and conservation easements.

Valier is located on the north shore of Lake Frances, along State Highway 44, in the central region of the county, and is comprised of approximately 525 acres. Approximately 26.4% of the land area within Valier is considered Vacant Land. Valier has a zoning ordinance in place that divides the town into commercial, industrial, and multiple residential categories.

#### 4.3. Future Land Use Projections

Future property types in Pondera County are anticipated to remain Farmstead, Vacant Rural, and/or Improved Rural for agricultural purposes. With the decline of agricultural acreage and number of farms/ ranches, along with the increase of population in rural areas of the County (See Table 3.2), the County will likely continue to see living land, or dispersed land use patterns. The use of Exempt Divisions allows land to remain in agricultural production while creating a parcel of land for housing. It is anticipated, as shown in Table 4.4, that future land use will include the steady use of Exempt Divisions with a consistently low average density of 3.7 people per square mile.

Year	Minor	Major	Exemption	Total
2016			11	11
2017	1		16	17
2018			5	5
2019	1		13	14
2020	2		29	31
2021			23	23
2022	1		12	13
2023			8	8

#### Table 4.4. Pondera County Subdivision Activity

It is no surprise the Exempt Division is the most common subdivision in Pondera County, as it is typically the most common division found in rural counties in Montana. Such Exempt Divisions include family member transfer, agricultural purpose, and common boundary relocation. The table also shows the few land developments which have occurred in the last seven years with a total of five minor subdivisions.

Minor subdivisions can create five or fewer parcels of land, whereas Major subdivisions can create six or more parcels of land. Exempt subdivisions are a division of land which is exempt from local government review. Please refer to the current Pondera County Subdivision Regulations for complete definitions and what qualifies as a subdivision.

Land use patterns for the development of residential and commercial property types will most likely continue to be clustered around existing communities and linear along major transportation routes. As seen in Table 3.2, Conrad has experienced a population decrease, while Valier is experiencing a population increase. Land use policy and regulations are especially important to help communities manage both growth and a declining population.

## 4.4. Policy, Regulatory, and Financial Items

The County's Growth Policy and Subdivision Regulations are primary tools employed to guide the use of lands and resources while protecting the rights of private landowners in Pondera County. Because nearly 16% of land in the county is Federal or State Lands, the Growth Policy is a major instrument for Pondera County to coordinate land management activities conducted by Federal or State agencies.

The subdivision review process is a policy to promote development and protect public health and safety, it does not regulate the location or type of land use development. There are a variety of additional tools that can be used by the County and incorporated city/towns to implement land use goals and objectives. Not all land use polices and regulatory tools are appropriate for rural Montana communities, and therefore, local governments must carefully consider the use of each of these in their deliberations regarding land use decisions.

- Policies that can be used to implement future land use goals and objectives are:
  - Land Use Policy
  - Long range planning
  - Targeted Economic Development Districts (TED)
  - Prime farmland / agricultural preservation
- **Regulatory tools** that can be used to implement and enforce future land use goals and objectives are:
  - Subdivision regulations, including design standards
  - Zoning regulation
  - Conservations Easements
  - Floodplain regulations
  - Buildings for Lease or Rent regulations
- Financial items that can be used to implement the future land use goals and objectives are:
  - o Grants
  - Taxation changes
  - Land acquisition
  - o Capital Improvement Plans
  - o Targeted Economic Development Districts (TED)
  - Tax Increment Finance (TIF) Districts
  - Education towards and development of more valuable commodities that thereby make ranches / farms more profitable

## 4.5. Land Use Goals and Objectives

Goal 4.1			
Preserve agricultural land and promote an environment for successful agricultural operations.			
Objectives	Actions		
Encourage development in areas that are not in agricultural production.	Local government to utilize right-to-farm protections in Montana Code. MCA 76-2-901. Agricultural activities – legislative finding and purpose. (1) The legislature finds that agricultural lands and the ability and right of farmers and ranchers to produce a safe, abundant, and secure food and fiber supply have been the basis of economic growth and development of all sectors of Montana's economy. In order to sustain Montana's valuable farm economy and land bases associated with it, farmers and ranchers must be encouraged and have the right to stay in farming. (2) It is therefore the intent of the legislature to protect agricultural activities from governmental zoning and nuisance ordinances. County Extension Agent to provide information regarding conservation easements and other incentives to preserve agricultural land. Commit to conducting additional studies and encourage activities that meet this goal. Local government to coordinate land use policies and infrastructure development to preserve water resources used by agricultural, recreational, municipal, and other beneficial users. Work with Pondera County/MSU Extension to take actions to educate and support the public in managing invasive species in croplands and pasturelands and regenerating degraded soils to prevent erosion and increase productivity. Local government to update subdivision regulations to reflect changes in state requirements or land use patterns and develop review procedures for exempt divisions, including review of filed documents that create divisions without survey.		

Goal 4.2			
Development that is compatible with existing land uses, protects small town character and minimizes negative impacts.			
Objectives	Actions		
Establish or maintain policies and regulations that promote compatibility with existing land uses, protects small town character and that minimizes negative impacts.	Coordinate with incorporated municipalities on preferred land use patterns and future expansion areas as identified in their Growth Policies.		
	Encourage new development to locate within existing communities or within areas identified for future growth.		

## 5. Housing

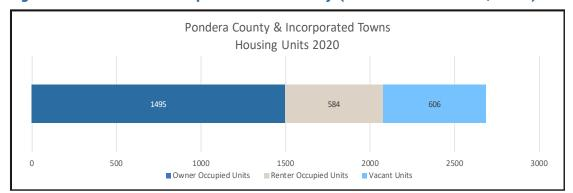
## 5.1. Current Housing Characteristics and Conditions

Housing is a primary concern of Pondera County as housing availability is low and much of the housing that is available is of poor quality. This issue, coupled with significantly increased prices, may be caused by a lack of economic incentive to build or maintain decent housing, difficulty building or maintaining homes due to the high cost of materials and labor, or elderly residents leaving homes unoccupied.

According to the Comprehensive Economic Development Strategy (CEDS) published by Sweetgrass Development in 2022, housing continues to be a concern in most central Montana counties. Housing is one weakness identified in the region, primarily due to both a diminished housing stock and an aging housing stock. To support these findings, according to information provided by Headwaters Economics, nearly 38% of the housing stock in Pondera County was built prior to 1969, which directly impacts the average home value in the County (Headwaters Economics, 2023).

Pondera County has a total of 2,685 housing units serving 2,079 households (Headwaters Economics, 2023). Information gathered during the 2020 Census indicates that Pondera County has a 67% homeownership rate, which is slightly below the average homeownership rate for the State of Montana at 69.5%. As the population of Pondera County has primarily been in decline since the 2010 Census, so has the rate of homeownership in the County, which was 69.9% at that time (U.S. Census Bureau, 2023).

The incorporated City of Conrad and Town of Valier both show an inventory of vacant housing, as illustrated by the data presented in Figure 5.2; however, with the high percentage of homes built prior to 1969, these vacant units may need significant repairs or be entirely uninhabitable.



#### Figure 5.1. Home Ownership in Pondera County (U.S. Census Bureau, 2023)

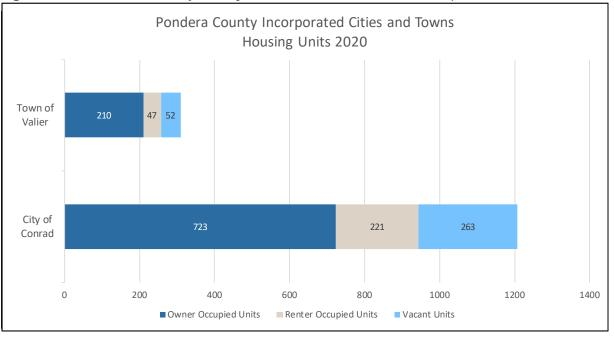


Figure 5.2. Home Ownership in City of Conrad and Town of Valier (U.S. Census Bureau, 2023)

Housing affordability is generally measured by the ratio of homeowner costs to total household income. Housing is considered to be affordable if homeowner costs, which include mortgage payments, real estate taxes, utilities, insurance, and various other fees, are less than 30% of the total household income. Affordable housing is often in the form of multi-family properties, and Pondera County has approximately 690 properties with 2 or more units (U.S. Census Bureau, 2023). Table 5.1 shows data obtained in 2020 and indicates that 25.6% of households in Pondera County are paying more than 30% of their total household income on homeowner costs, and 26.7% are paying more than 30% of their total household income on rent (Headwaters Economics, 2023). However, the amount spent on rent in both Conrad and Valier is significantly higher than in the County as a whole, which indicates a lack of affordable rental housing in those areas.

Percent of Households with Housing Costs Greater than				
	30% of	Total Househo	old Income	
	Pondera City of Town of County Conrad Valier Montai			
Mortgage Costs	25.6%	22.6%	22.5%	28.8%
Rent	26.7%	45.7%	66.7%	40.4%

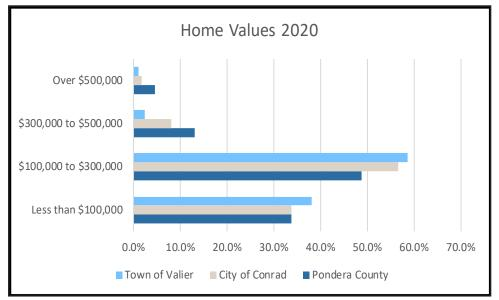
### Table 5.1. Housing Affordability (Headwaters Economics, 2023)

The percentage of Low to Moderate Income (LMI) residents in Pondera County and the incorporated cities and towns ranges from 15.8% in the City of Conrad to 24.4% in the Town of Valier, with Pondera County falling between the two at 18.2% (Headwaters Economics, 2023). Housing Choice Vouchers, which are distributed through the Montana Department of Commerce Housing Division, allow low-income families to pay no more than 30% of their income in rent, and disperses the remaining rent directly to the landlord. Subsidized housing in Pondera County is listed in Table 5.2.

Location	Name	Type/Description	Number of Units
Oomrad	Missile Court	Multi-family rental housing	(3) One-bedroom
Conrad	Apartments		(21) Two-bedroom

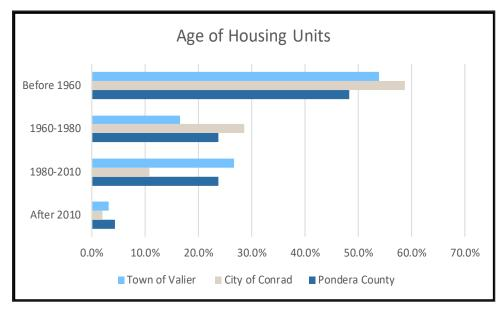
Home values in Pondera County have been steadily increasing since 2010, when the median value of a home was \$86,200. Based on 2020 Census data, the median home price in Pondera County was approximately \$138,900 (U.S. Census Bureau, 2023). According to the 2022 CEDS written by Sweetgrass Development, a primary goal for the region is generally to "increase available housing with special emphasis on increasing the supply of affordable and workforce housing". Specifically, the CEDS identifies an overall goal to "Increase available housing with special emphasis on increasing the supply of affordable and workforce housing the supply o





The majority of Pondera County is rural in nature, and in general, is comprised of older housing which does not provide the same investment value as housing in larger cities and towns. Approximately 48% of the homes in Pondera County were constructed prior to 1960 and are likely in need of repair or improvements based on their age. In addition, homes in rural communities often need rehabilitation or retrofitting for energy efficiency. Pondera County and the Town of Valier do not impose any building permit requirements for buildings erected in the County other than those required by the State of Montana (verify). The City of Conrad requires building permits within the city limits only.

The County and its incorporated cities and towns do impose regulations according to Montana Code Annotated (MCA) 76.8.1 for the administration and enforcement of the creation of four or more buildings for lease or rent on a single tract (State of Montana, 2023).





### 5.2. Anticipated Future Housing Issues

Pondera County is experiencing slight population growth in the last two years after a long, steady population decline since 2010. As more people seek a rural way of life, Pondera County has seen the largest increase in the age ranges of 18-34 and 65 and over (Headwaters Economics, 2023). Interest in living in Pondera County by telecommuters or retired individuals over the last several years may account for this change in population demographics. Therefore, affordable housing that supports the needs of seniors and young families will continue to be in demand. The age of housing in general, as well as the availability of affordable housing, may be a barrier to a greater increase in population, particularly in the more urban regions of the County.

To attract young individuals and families seeking to relocate or return to the area, there will be a need for quality, affordable housing; however, it must be noted that with an increase in improved housing that attracts population to the area, there needs to be corresponding improvements in services that support the health and wellbeing of that population group. This includes medical and emergency services, fire protection, and law enforcement. Many of these services are performed by local volunteers, which, in general, average over 45 years of age. It is critical that younger members of the population become engaged in volunteering or it may become more difficult to staff emergency and fire protection service agencies.

In addition to the housing stock, there is a shortage of land or affordable lots suitable to support development of new housing where infrastructure is readily available in Pondera County and surrounding cities and towns.

The City of Conrad has ample capacity in both their water system and wastewater system to accommodate future growth (See Section 8) but may require additional distribution lines to serve new areas. The Town of Valier also has excess capacity in their water and wastewater systems for population growth.

Housing resources that would be available to the residents of Pondera County include:

- Montana Department of Commerce (MDOC):
  - Federal Community Development Block Grants (CDBG) managed by MDOC
  - o CDBG Large-Scale Multi-Family Housing Development and Rehabilitation Grants
  - o CDBG Small-Scale Single-Family Housing Rehabilitation Grants
- HOME grants provided by HUD and MDOC
  - Homebuyer Assistance
  - o Affordable Housing Development and Rehabilitation Grants
- Housing Trust Fund construction, rehabilitation, and preservation of affordable rental housing for extremely low-income families
- USDA Rural Development
  - Housing Repair Loans & Grants
  - Community Facilities Direct Loans & Grants multifamily and single-family housing programs
- NeighborWorks in Great Falls, MT
  - Homebuyer education
  - o Rental assistance
  - Home improvement assistance
- Opportunities Inc. in Great Falls Housing services for LMI individuals and families, emergency housing assistance, and housing choice voucher assistance.
- Area III Agency on Aging in Conrad

## 5.3. Housing Goals and Objectives

Goal 5.1			
Meet housing needs for all ages, incomes, and special needs groups.			
Objectives	Actions		
Expand housing stock to meet the need for Low to Moderate Income (LMI) families and first-time homebuyers.	Utilize housing organizations such as the Great Falls Housing Authority or Neighborworks to seek resources to improve housing quality, condition, and availability and support efforts to build affordable homes and rentals, including single family homes.		
Encourage development/ improvement of	Local government/planning board to have efficient processes in place that encourage housing development.		
affordable homes and rentals to meet the needs of a growing workforce, including single family homes.	Local government to support housing developers with access to grant and loan funding for multi-family and single-family housing (CDBG, HOME, Housing Tax Credit).		
Develop a variety of housing types to	Promote and encourage the use of commercial and residential structures, including historic preservation of buildings, to develop rental units in currently unused spaces (i.e., above businesses, within unused government facilities).		
meet the needs of the changing population.	Local government exercises policies to promote development of multi-family rental units in incorporated areas where infrastructure and services are readily available.		
	Support grant and loan applications for the rehabilitation of existing housing designated for LMI and senior residents.		
Affordable housing for all populations.	Work with housing agencies and lenders to promote programs for home improvement and rehabilitation.		
	Support policies and regulations that encourage affordable housing developments.		

## 6. Economic Development

The remoteness of Pondera County and the incorporated City/Town within the County, limited employment opportunities, and limited goods and services all have an effect on the overall economy of the area. Of the total County population of 5,911 residents, 4,489 are over the age of 18 and 2,564 are currently working. Agriculture-related workers make up 19.5% of the employed labor force, 26.5% are employed by education and health care industries, and 11.9% are employed with retail trade.

#### 6.1. Employment

Total average employment in Pondera County has remained relatively stable since 2010, with approximately 43% of the population over 16 years of age currently in the labor force (Headwaters Economics, 2023). As evidenced in the data in Table 6.1, Pondera County, the City of Conrad and the Town of Valier report the primary industries as education, healthcare and social assistance services. Other industries that employ a significant portion of the workforce include agriculture and retail trade, and in the Town of Valier, construction.

### Table 6.1. County, City and Town Industries (Headwaters Economics, 2023)

	Pondera County	City of Conrad	Town of Valier
Number of Civilian Employees	2,564	1,153	209
Industry		% of Workford	e.
Agriculture, forestry, fishing, hunting and mining	19.5	8.9	13.4
Construction	4.3	5.3	15.3
Manufacturing	1.1	2.1	0.0
Wholesale trade	6.4	10.8	3.3
Retail trade	11.9	16.0	9.1
Transport, warehousing and utilities	6.2	2.9	3.3
Information	0.9	1.6	0.0
Finance, insurance and real estate	2.5	3.8	0.0
Professional, management, administration, waste management	4.3	6.5	7.2
Education, health care, social assistance	26.5	22.4	33.0
Arts, entertainment, recreation, accommodation, food	5.7	7.5	5.3
Other services, except public administration	3.3	2.4	5.3
Public Administration	7.3	9.9	4.8

Agriculture plays an important role in the economy of western Montana and along the Rocky Mountain Front, with nearly 77% of the land in Pondera County being dedicated to the industry. According to data published by the U.S. Department of Agriculture, agricultural land in Pondera County is comprised of 486 farms, with 804,578 acres in farmland. The market value of agricultural products sold totaled approximately \$111 million, and government subsidies to farm operators funded an additional \$10.5 million (U.S. Department of Agriculture, 2017). Government appropriations include such items as crop insurance premiums, and disaster, conservation, and commodity subsidies.

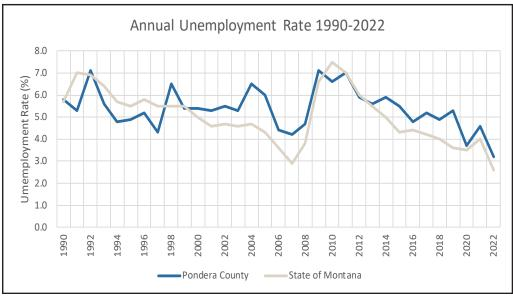
Crops			
Grains, oilseeds, dry beans, dry peas	\$67,479,000		
Other crops and hay	\$8,378,000		
Livestock, Poultry and Products			
Poultry and eggs	\$2,084,000		
Cattle and calves	\$20,673,000		
Sheep, goats, wool, mohair, milk	\$629,000		
Horses, ponies, mules, burros, donkeys	\$102,000		
Other animals and animal products	\$2,255,000		

## Table 6.2. Agricultural Industries (U.S. Department of Agriculture, 2017)

Pondera County ranks 7<sup>th</sup> in the State of Montana for total agricultural product sold, 3<sup>rd</sup> in the State for crops sold and 24<sup>th</sup> in the State for livestock, poultry and associated products sold (U.S. Department of Agriculture, 2017). These numbers provide evidence that the agricultural industry has a large impact on the overall economic health of the County and its residents. Information outlining the number of farms and total acres in farmland in Pondera County can be found in the Land Use Section, Chapter 4, of this document.

Unemployment in Pondera County was 2.3% as of December 2022, which is 4.4% lower than it was in April 2020, and is slightly below the State unemployment rate of 2.6%. In general, employment in Pondera County has remained relatively stable, with a few considerable fluctuations between 2004 and 2010. The lowest recorded unemployment rate recorded since 1990 was 2.0% in September 2022, and the highest rate was 7.2 in February 2009 (U.S. Bureau of Labor and Statistics, 2023).





## 6.2. Income

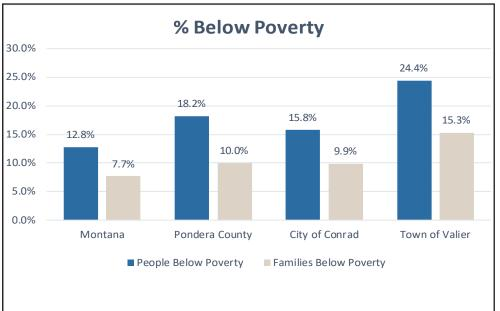
Based on information published by Headwaters Economics, in 2020, Pondera County has a per capita income of \$27,114 and a median household income of \$54,235 (Headwaters Economics, 2023). By definition, the per capita income is calculated by dividing the County's total income by the population of the County. In contrast, the median household income is based on the total number of households and families in the County, including those with no income, and is based on individuals aged 15 and over reporting an income (U.S. Census Bureau, 2023).

In the time frame from 2016 – 2020, the income range of \$50,000 - \$74,999 contained the most households, with 18.7% represented, while 17.8% of households earned less than \$25,000 annually.

Income and Benefits (dollars)	Pondera County	City of Conrad	Town of Valier
Mean earnings	\$69,049	\$59,022	\$75,385
Mean Social Security income	\$18,804	\$18,945	\$17,709
Mean retirement income	\$18,827	\$16,925	\$17,889
Mean Supplemental Security Income (provided to adults and children with disability or blindness and people age 65+ who meet financial qualifications)	\$11,181	\$11,030	\$8,420
Mean cash public assistance income	\$4,488	\$2,692	\$0

Table 6.3. Household Income Statistics (Headwaters Economics, 2023)

Historically, poverty levels in Pondera County are greater than the State averages, as shown in Figure 6.2; however, the County ranks 12<sup>th</sup> of 56 counties for the highest poverty levels in Montana.



## Figure 6.2. Poverty Levels (Headwaters Economics, 2023)

Tourism expenditures in Pondera County have been fairly steady since 2010, with a sharp increase in spending in 2021-2022. The expenditures captured in the data include campground expenses, gambling, fuel, grocery, lodging, license/fees, Made in Montana products, outfitter/guide expenses, vacation rentals, restaurant/bar, and retail purchases. Due to the COVID-19 pandemic, data was not collected in 2020; however, it is likely that the large increase in spending is due to the pandemic and the large increase in travel that occurred once travel regulations were lifted.

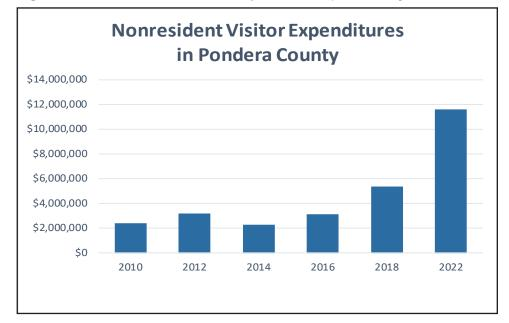


Figure 6.3. Nonresident Visitor Expenditures (University of Montana, 2023)

### 6.3. Future Projections for Economic Development

Pondera County, including both incorporated and unincorporated cities and towns, has seen a steady population decline since 2010, with a recent growth trend beginning in 2020. Likely attributed to both resident retention and in-migration, this trend may also be indicative of the widespread migration to more rural areas due to the COVID-19 pandemic.

Growth in population reinforces the need for continued economic development, the attraction of new industry, and increased opportunities for tourism. Promoting the opportunity to enjoy a rural lifestyle, while still earning competitive wages, will continue to attract people to the area and bolster the economy.

One way to evaluate the economic sectors that deserve the most focus when working to improve the economy of Pondera County is to evaluate the number of jobs in each industry, as identified in Table 6.1, and compare that to the number of jobs in each industry within the State of Montana. Base industries are those that have a higher percentage of the workforce locally as compared to statewide percentages, and expansion of these industries will result in additional growth of the overall economy. Likewise, industries that have a lower percentage of the workforce locally as compared to statewide percentages represent areas that may offer new opportunities for economic development strategies. See Table 6.4 for an overview of those industries likely to provide the most economic development.

NAICS Title	Pondera Employment 2020	Pondera Employment Shares 2020	Benchmark Region (Montana) Employment 2020	Benchmark Region (Montana) Employment Shares 2020	Location Quotient (LQ)
Agriculture, Forestry, Fishing & Hunting, Mining	499	0.1946	33,072	0.0636	3.060
Construction	110	0.0429	42,680	0.0821	0.523
Manufacturing	29	0.0113	25,990	0.0500	0.226
Wholesale Trade	165	0.0644	11,009	0.0212	3.040
Retail Trade	304	0.1186	63,971	0.1230	0.964
Transportation and Warehousing, Utilities	160	0.0624	27,257	0.0524	1.191
Information	23	0.0090	8,224	0.0158	0.567
Finance and Insurance, Real Estate	64	0.0250	28,210	0.0542	0.460
Professional, Scientific, and Management	111	0.0433	45,656	0.0878	0.493
Educational Services & Health Care	680	0.2652	120,662	0.2320	1.143
Arts, Entertainment, and Recreation, Accommodation & Food Services	147	0.0573	59,115	0.1137	0.504
Other Services (except Public Administration)	85	0.0332	25,014	0.0481	0.689
Public Administration	187	0.0729	29,183	0.0561	1.300
Total	2,564	1.0000	520,043	1.0000	

LQ greater than 1.25: Base industry whose expansion will result in increased growth

## Table 6.4. Employment Data for Pondera County, Montana (Headwaters Economics, 2023)

Although there are numerous active oil and gas wells in Pondera County, there is little activity related to natural resource extraction and the employment opportunities that industry might provide, with only 0.6% of the civilian employed population in the oil, gas and mining industry (U.S. Census Bureau, 2023). Alternative energy resources, like wind, are not likely to be a large source of economic development. Wind energy projects are developed by companies that seek out the areas with the strongest wind resource but also review other critical factors like access to land, access to transmission lines, ability to sell the electricity, and public engagement. While there are no active wind energy projects in Pondera County, the Valier school district is part of the Wind for Schools Program, which is funded by the U.S. Department of Energy and aims to provide an accessible, working wind turbine to support educational efforts (Montana State University, 2023).

Due to the lack of population, industry, and employment opportunities, it is critical that the County, which has a large amount of state and federal land in its land base, continues to receive Payment in Lieu of Taxes (PILT). This form of payment from the Federal government, which takes the place of full tax payment, is subject to congressional approval. The failure of this program without a viable replacement would be devastating to the operation of Pondera County government.

Goal 6.1 Diversify and expand the current economy with industries that do not threaten the rural lifestyle and/or create a strain on public services.				
Attract businesses that do not create a strain on public services and increase the number of jobs that pay a living wage.	Work with Chambers of Commerce and other programs to support entrepreneur training and programs.			
	Utilize SEDC for business retention efforts, which includes identifying local business needs for resources and training and that encourages local job creation.			
	Work with SEDC, Made in Montana, Grown in Montana and Chambers of Commerce to support local businesses and promote niche markets for local products.			
	Work with SEDC to develop and implement a long-range economic plan that builds on the strengths of the County, such as agricultural production, natural resources, water, rail, access to Interstate 15, and energy transportation corridors.			
	Participate in local CEDS planning and work with Sweetgrass Development and Pondera Port Authority to qualify for funding opportunities.			
	Local government and organizations such as the MSU Extension Service to encourage value added agriculture practices that may integrate production with processing of agricultural products.			

### 6.4. Economic Development Goals and Objectives

## 7. Local Services

## 7.1. Fire Protection

Headwaters Economics produces a Wildfire Risk Report, in cooperation with the U.S. Forest Services, that "presents data about wildfire risk, socioeconomic vulnerability, and land use to help communities understand their relative wildfire risk profile" (Headwaters Economics, 2023). This report shows that populated areas in Pondera County have, on average, greater wildfire likelihood than 14% of counties in the State of Montana, and that 65% of homes in the County are exposed to wildfire from indirect sources, such as embers or home-to-home ignition.

Pondera County, in conjunction with numerous State and Federal agencies, completed a Community Wildfire Protection Plan which was adopted in May 2007. This plan aims to make Pondera County and its residents "less vulnerable to the negative effects of wildland fires through the effective administration of wildfire hazard mitigation grant programs, hazard risk assessments, wise and efficient fuels treatments, and a coordinated approach to mitigation policy through federal, state, regional, and local planning efforts" (Pondera County, 2007).

Fire protection in Pondera County is primarily provided by the Pondera County Rural Fire District, which is comprised of rural departments stationed in Brady, Conrad, Dupuyer and Valier. In addition, the City of Conrad Fire Department has a cooperative agreement with the Pondera County Rural FD.

The DNRC provides wildland fire protection on State lands and private lands that have signed up for this service under the affidavit program. The Helena - Lewis and Clark National Forest and BLM, have fire protection responsibility for all USFS and BLM lands, respectively, in Pondera County. Mutual aid agreements are in place between Pondera County and all municipalities. The County has a cooperative fire control agreement with the Montana DNRC and mutual aid agreements with the DNRC, BLM, several surrounding counties, and individual fire companies in neighboring counties.

A Statewide Offset Agreement was recently updated and, as a result, the Rocky Mountain Ranger District is entering into an agreement with the Lewistown Bureau of Land Management (BLM) Office to take suppression responsibility for essentially all federal lands west of highway 89. There are 57,993 acres of State Lands in Pondera County, for which the DNCR provides wildland protection. The location of State Lands is identified in Section 4, Figure 4.1. The Lewistown BLM currently has suppression responsibility with no local resources; therefore, the RMRD will be responsible for state lands along the Rocky Mountain Front. This includes BLM, Bureau of Reclamation, and US Fish & Wildlife properties.

The State of Montana Disaster and Emergency Services (DES) is currently creating new Regional Hazard Mitigation Plans that will encompass the counties, municipalities and tribal nations within each region. Pondera County is part of the Central Montana Regional Hazard Mitigation Plan, which is one of 13 counties and 2 tribal nations represented within this plan. This Plan includes an individual section for each entity, as well as a regional overview, and contains a section on Wildland Fire. This plan references the 2007 Pondera County Community Wildfire Protection Plan (CWPP), which describes the resources available for fire protection in Pondera County, summarized in Table 7.1.

Fire District	Description	Priorities / Issues
Pondera County Rural Fire District	Fire district covers most of Pondera County and is comprised of rural departments stationed in Brady, Conrad, Dupuyer and Valier. District has mutual aid agreements with other counties and agencies.	Due to cost and lack of equipment, digital communication is not an option at this time. Additional training for volunteers would be beneficial, but it is expensive, and volunteers cannot always take time off work to attend.
City of Conrad Fire Department	The Fire Department covers any fires located within the city limits of Conrad. Open burning is not permitted inside the city limits. Pondera County Rural Fire District also responds to city fires.	Updating the current fire trucks would be beneficial to the department. The Department also needs a new pumper truck with 1,000 gallon capacity, a top mount panel for safety, and a double cab for firefighter safety while putting on SCBA.
Valier VFD		New firehall
Heart Butte VFD		In need of a Type 6 pumper truck and an additional slip tank.
Dupuyer VFD	The Fire Department operates with a yearly levy based on property tax revenues from fire district residents, averaging \$6,000 yearly.	New firehall
Brady Fire Department	The Brady Fire Department covers a rural farming district with both interstate and rail lines within, as well as several missile silos and two command centers.	Need to replace both one- ton trucks and a tender truck, upgrade radios, and install new siding on the fire hall.

#### Table 7.1. Pondera County Fire Districts (Pondera County, 2007)

#### 7.2. Law Enforcement

Law enforcement services in Pondera County are primarily provided by the Pondera County Sheriff's Department, with additional services provided by the City of Conrad Police Department and the Bureau of Indian Affairs (BIA). The Pondera County Sheriff's Office is located in Conrad, with a resident deputy in Dupuyer and two resident deputy officers in Valier.

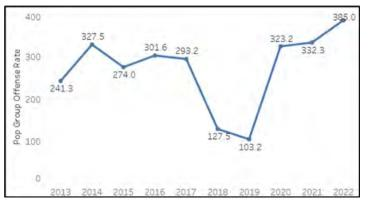
The sheriff's office is responsible for duties associated with enforcing state and local laws, such as investigation of crimes, preserving the peace, patrolling county roads, animal control, serving warrants of arrest and overseeing the detention center. Duties not required by law are also provided, such as livestock/branding inspections, drug and violence education, and oversight of Search and Rescue (Pondera County, 2023).

The BIA Office of Justice Services (OJS) is responsible for law enforcement within the boundaries of the Blackfeet Indian Reservation, with assistance provided by the County Sheriff, State Highway Patrol, and/or FBI. The OJS is tasked with community safety through law enforcement, tribal courts, and detention/corrections services.

The Pondera County Jail is a medium-security detention center located in the City of Conrad and is operated by the Sheriff's Office. The facility has capacity for 13 inmates, including some single-person cells.

In 2022, Pondera County was among the counties in the State with the lowest offense rate per 10,000 people. With a population of 6,078 there were 234 offenses, which translates to 385 offenses/10,000 people (Montana Board of Crime Control, 2023). This rate has been highly variable since 2013, with a sharp rise in offenses occurring since 2019. See Figure 7.1.





In Pondera County, between 2017-2022, violent crimes reported were primarily aggravated assault, with a total of 49 cases. During that same time period, there were also three forcible rape charges and one robbery charge (Montana Board of Crime Control, 2023).

#### 7.3. Disaster and Emergency Services

Pondera County maintains disaster and emergency services (DES) staff that are responsible for maintaining an emergency services system, including mitigation, preparedness, response and recovery. The County DES Coordinator also acts as the Pondera County Rural Fire Coordinator and the Floodplain Administrator.

Pondera County DES assists with education and outreach relating to hazard mitigation, such as fire mitigation programs, national weather service StormReady, local citizen groups that communicate hazard risks, and other ongoing public education programs for fire safety, responsible water use, and household preparedness, just to name a few (Montana DNRC, 2023).

#### 7.4. Public Health

The Pondera County Health Department, located in Conrad, provides resources, information and access to health care services. It is governed by the Pondera County Board of Health and Board of County Commissioners. Programs and services administered by the County Health Department include immunizations, cancer screening, emergency preparedness, Women, Infants and Children Nutritional Supplement (WIC), and mental health resources.

Logan Health Conrad (LHC), formerly the Pondera Medical Center, is a 20-bed critical access hospital located in Conrad. The facility provides 24/7 emergency room services, ambulance, laboratory and testing, imaging and radiology, a helipad for transport services, and telestroke services. In addition to the hospital, Logan Health operates the Hogan Health Rural Health Clinic and the Logan Health Care Center facilities. The Clinic, located in Conrad, provides accessible care for the surrounding area. The Care Center, also located in Conrad, is a 59-bed nursing home offering 24-hour care and nursing services. 14 of the rooms are located in the Special Care Unit, which is designated for residents with advanced memory loss and confusion.

In 2022, in conjunction with the Montana Office of Rural Health, Logan Health Conrad conducted a Community Health Needs Assessment. The assessment is an overview of the current health status in Pondera County, and community-based objectives and approaches for improving health and guality of life. Within the Needs Assessment, Goals and Objectives were identified to set priorities for public health system challenges or needs. These include (Montana Office of Rural Health, 2022):

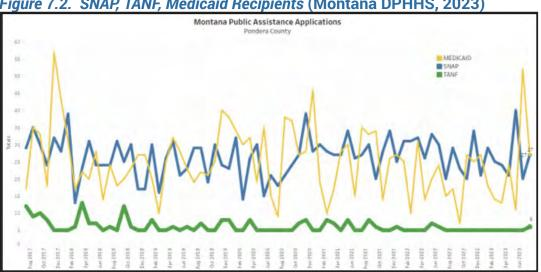
- Goal 1: Enhance Access to healthcare services in Pondera County.
  - Improve access to primary care services at LHC.
    - 0 Improve access to specialty care services at LHC.
    - Explore new modalities to enhance LHC's outreach and communication. 0
- Goal 2: Enhance Logan Health Conrad's chronic care management and prevention efforts to reduce chronic disease burden.
  - Host or sponsor community events that promote prevention and wellness. 0
  - 0 Enhance chronic care management services and resources at LHC.
  - 0 Enhance health educational offerings available through LHC.
- Goal 3: Enhance mental and behavioral health services in Pondera County. Continue to promote and provide behavioral health resources in Pondera County.

Marias Healthcare, based in Shelby, Montana, operates a medical/podiatry clinic in the Town of Valier that is open two days a week. In addition, they operate a medical, podiatry, and behavioral health clinic in the City of Conrad.

#### 7.5. Social Services

#### Public Assistance

The Montana Office of Public Assistance administers the Supplemental Nutrition Assistance Program (SNAP) which provides nutrition assistance for income-eligible households, as well as the Medicaid program and the Temporary Assistance for Needy Children (TANF) Program. Individuals can also apply for Medicaid, SNAP and TANF via phone (1-888-706-1535) or online at www.apply.mt.gov. Pondera County has had a recent decrease in Medicaid recipients, and a slight increase in individuals receiving SNAP and TANF assistance, as shown in Figure 7.2.



#### Figure 7.2. SNAP, TANF, Medicaid Recipients (Montana DPHHS, 2023)

#### **Child and Family Services**

Pondera County is served by the Montana Department of Public Health and Human Services (DPHHS) Child & Family Services Division through an office in Conrad. This service protects children who have been or are at risk of abuse, neglect or abandonment. The division assists with placing children in Foster Care and also provides support for adoption. Ideally, the goal is to maintain a child with its parents through reunification services that include counseling, parent education, and in-home services. The Center for Mental Health serves 11 communities in four north-central Montana counties, including Pondera County. The Center is located in Conrad, and provides a number of services, including substance abuse counseling, domestic violence intervention, veteran's services, and outpatient therapy, just to name a few (Montana DPHHS, 2023). The Pondera County Health Department also provides Social Services, such as mental health resources and tobacco use and prevention.

#### Senior Services

Pondera County has three Senior Citizen Centers, located in Conrad, Heart Butte, and Valier. The Montana Area Agencies on Aging are non-profit agencies that address the needs and concerns of older residents at the local level. Pondera County is located in Montana Area III Agency on Aging, which serves seven Montana counties.

#### 7.6. Education

The Superintendent of Public Schools in Pondera County is responsible for "annual final school budgeting and levy processes; home school student registration; teaching and bus driver registration and monitoring; approval of transportation contracts and certificates; preserving all permanent school records in Pondera County of teachers, boards, elections, and transportation; serving as Superintendent of rural schools or schools without administration; advising school trustees" (Pondera County, 2023). The office of the Superintendent is in the County courthouse.

Pondera County has five public school districts: Conrad Public Schools, Dupuyer Elementary, Heart Butte K-12 Schools, Miami Elementary, and Valier Public Schools. Enrollment numbers for the public schools are shown in Table 7.2.

School	Grades Served	2022-2023 Enrollment	2021-2022 Enrollment	2020-2021 Enrollment	2019-2020 Enrollment
Conrad High School	7 <sup>th</sup> - 12 <sup>th</sup>	153	138	143	124
Meadowlark Elementary	K – 3 <sup>rd</sup>	157	157	153	165
Utterback Middle School	4 <sup>th</sup> - 6 <sup>th</sup>	119	115	105	110
Utterback Middle School	7 <sup>th</sup> – 8 <sup>th</sup>	69	81	69	77
Dupuyer Elementary	K – 8 <sup>th</sup>	21	16	14	18
Heart Butte Elementary	K – 5 <sup>th</sup>	95	100	86	100
Heart Butte 6 <sup>th</sup> – 8 <sup>th</sup>	6 <sup>th</sup> - 8 <sup>th</sup>	39	43	27	32
Heart Butte High School	$9^{th} - 12^{th}$	74	82	66	63
Miami Elementary	K – 8 <sup>th</sup>	34	32	36	31
Valier Elementary	K – 6 <sup>th</sup>	78	68	71	64
Valier Elementary	7 <sup>th</sup> – 8 <sup>th</sup>	24	20	19	16
Valier High School	9 <sup>th</sup> - 12 <sup>th</sup>	46	42	45	46

#### Table 7.2. Pondera County School Enrollment (Montana Office of Public Instruction, 2023)

The Valier School District also manages the Kingsbury School Attendance Center, which is located on the nearby Hutterite Colony. The Valier School District supplies the teacher for the Kingsbury Center, while the Colony furnishes the land and building.

The community of Brady, located in Pondera County, is within the consolidated Dutton-Brady School District. The residents of Brady are working together to attach their land to the Conrad School District, which will distribute state funds and property taxes associated with the Brady students to the Conrad School District. The Dutton-Brady School District also includes three schools located on Hutterite Colonies in Pondera County. Midway Colony, located approximately 5 miles west of Brady, and Pondera Colony, located between Valier and Dupuyer. These attendance centers are similar to the Kingsbury Center. The Midway Colony also had an elementary school serving grades Pre-K through 8. The Birch Creek Colony is an attendance center in the Dupuyer School District which is also similar to the Kingsbury attendance center.

There is one private school located in Pondera County, the Conrad Christian School, which serves 31 students in grades Pre-K – 8th. Families that opt for home schooling must register with the Pondera County Superintendent of Schools.

Post-secondary opportunities are limited to online courses offered via internet sources. Nearby institutions offering post-secondary education include:

- University of Providence, Great Falls
- Montana State University Northern, Havre
- Montana State University College of Great Falls

#### 7.7. Noxious Weed Management

The Pondera County Long Range Plan, completed by the Conrad NRCS Field Office and Browning Tribal Service Center, was completed in 2020. The plan states "Noxious weeds continue to be an issue across the county as more noxious weeds are reported and larger infestations are found. Education, outreach, and coordination to feasibly address this issue continues to be a challenge" (Conrad NRCS, 2020). Biological control and chemical application, as well as livestock management, are identified in the Plan as the primary means of weed control.

Pondera County has a Weed Board, comprised of five citizens, a member from the Pondera County Extension and one member of the Pondera County Commission.

#### 7.8. Land Conservation/Resource Management

The vision for the Pondera County USDA NRCS Long Range Plan is to "improve the natural resources on private and tribal lands through focused collaboration" (Conrad NRCS, 2020). The Long-Range Plan, developed by the NRCS Conrad Field Office, with help from the Pondera County Conservation District and numerous other contributors, highlights high priority resource concerns and sets a direction for Target Implementation Plans (TIP). Areas targeted for improvement within the Plan include:

- Honeybee pollinator and wildlife habitat improvement.
- Ditch to pipe (irrigation delivery systems).
- Soil acidity
- Soil health improvements related to intensive grazing management.
- Improved soil health on cropland.

Based on information gathered from the local working group responsible for the Plan, identified the following priorities related to natural resource problems:

- Pollinator habitat and wildlife habitat.
- Soil health, including soil acidity and salinity.
- Herbicide resistance.
- Field gully erosion, water erosion and wind erosion.
- Noxious weeds.
- Irrigation efficiency.
- Range land health.
- Irrigation waste ways.
- Streambank erosion.
- Wildfire.

#### 7.9. Communications

#### Telephone

3 Rivers Communications telephone service is available in the majority of Pondera County, with limited services available in the Conrad area. CenturyLink also provides phone service within Conrad, but not in rural areas. Cellular Telephone Companies with licenses in all or parts of Pondera County include T-Mobile, AT&T wireless and Verizon. 3 Rivers has a database of existing cell tower infrastructure and is working to expand the capabilities of existing cell towers.

3 Rivers has recently prioritized the installation of fiber optic service to every household they serve and the base infrastructure for fiber optic internet, which is funded by the American Rescue Plan Act (ARPA).

#### Broadband

*"Montana's broadband connectivity is a critical resource for purposes of education and employment, to access eGovernment services, and to participate broadly in our global world"* (Montana State Library, 2023).

With the recent work completed by 3 Rivers Communication in 2020, almost every home and business 3 Rivers serves in Pondera County is now connected directly to the Internet through its fiber optic network. 3 Rivers has invested tens of millions of dollars in these areas over the past 15 years. Customers connected via the fiber optic network can receive Internet speeds of up to 1 Gbps or more. CenturyLink also offers broadband services in Conrad.

#### 7.10. Electricity and Gas

#### Northwestern Energy

Northwestern Energy is the electric and natural gas utility that serves the incorporated towns of Pondera County. The Northwestern Energy service territory covers approximately 107,600 square miles or 73% of Montana. This area includes 288,000 electric customers and 151,000 natural gas customers in the western two-thirds of Montana. Northwestern Energy electric transmission system consists of over 7,000 miles of transmission lines and associated terminal facilities. The Northwestern Energy system has interconnections to five major transmission systems located in the Western Systems Coordinating Council (WSCC) area, as well as one interconnection to a system that connects with the Mid-Continent Area Power Pool (MAPP) region. Northwestern Energy also has programs for net metering, renewable energy and energy conservation.

#### Sun River Electric Cooperative

Sun River Electric Cooperative was first organized as Sun River Electrification in 1937. It opened its headquarters in Fairfield the following year and still operates at that location. The first electric service was installed in the Sun River Valley from Vaughn to Simms and north to Fairfield Bench. Today Sun River Electric serves consumers in Cascade, Teton, Pondera, Lewis & Clark, Choteau, Liberty, Toole, and Judith Basin counties. In Pondera County, the Sun River service territory includes Conrad, Valier, Ledger and Dupuyer. Northwestern Energy provides the majority of service within the City of Conrad.

#### 7.11. Future Need for Additional or Improved Services

Population levels and the economic status of Pondera County is largely dependent on available and existing job opportunities that are available; therefore, working to improve broadband services and install additional fiber optic lines is one way that Pondera County can continue to be competitive in attracting and maintaining new and existing residents and businesses.

#### 7.12. Local Services Goals and Objectives

Goal 7.1			
Meet safety needs for all residents of Pondera County.			
Objectives	Actions		
Provide emergency	Local government to implement and maintain the Pre-Disaster Mitigation Plan and Community Wildfire Protection Plan.		
response, fire and medical care services for all residents in Pondera County.	Promote efforts by Montana Department of Natural Resources and Conservation (DNRC) to study and mitigate flood prone areas and update flood maps.		
	Support fire departments and emergency medical response teams to maintain service and encourage volunteers.		
Goal 7.2			
Provide competitive cell	phone and internet service for all residents.		
Objectives	Actions		
Encourage improved service by communication providers.	Support the efforts of local communication providers to install services that provide residents and businesses with competitive communication access.		

## 8. Public Facilities

#### 8.1. Transportation

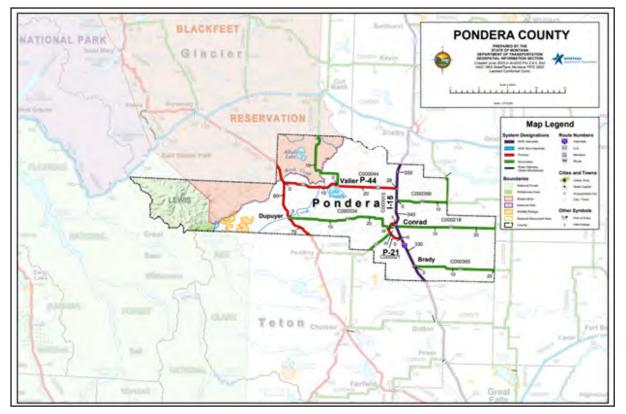


Figure 8.1. Pondera County Highway Map (Montana Department of Transportation, 2023)

Pondera County has an extensive network of local roads that are under the jurisdiction of the Montana Department of Transportation (MDT), the Pondera County Road Department, and the incorporation municipalities of Conrad and Valier.

The Pondera County Road and Bridge Department is responsible for an extensive network of roads and bridges throughout the unincorporated portion of the county that are not included in the state highway system, which is shown in Figure 8.1. The County is responsible for approximately 800 miles of roads and 64 bridges. The road and bridge department budget is generally used for road maintenance, equipment, and personnel, and is funded from the county general fund, gas tax, grants, and Payment in Lieu of Taxes (PILT) funds. PILT funds are received from the Federal government for public lands within the county. The incorporated municipalities maintain the local alleys and streets within their city/town limits. The major arterials within city/town limits are typically state or county highways, while residential streets are local city streets.

#### Table 8.1 County Road & Bridge Information

Pondera County Road & Bridge Information		
Miles of Paved Roads	40	
Miles of Gravel Roads	760	
# Bridges over 20-feet in length	51	
# Bridges 20-feet or less in length 13		

As identified in Table 8.2, bridges are broken into two categories:

- Major Structure: bridges greater than 20-feet in length, which are inspected biennially by the MDT. Based on current MDT records, there are 99 bridges in this category located in Pondera County. Although major structures are inspected by MDT, they may be the fiscal responsibility of Pondera County for repair or replacement. Of these 99 bridges, 51 bridges are the responsibility of Pondera County.
- Minor Structure: bridges less than 20-feet in length, which are not inspected regularly by MDT or Pondera County crews. There are currently 13 bridges in this category that are the responsibility of Pondera County.

Pondera County also contains roads on the Interstate System, the National Highway System (primary roads), and the State Highway System (secondary roads), as shown in Figure 8.1. Federal and State highways are eligible for Federal funds and are within the jurisdiction of the Montana Department of Transportation (MDT). MDT prepares a Statewide Transportation Improvement Program (STIP) annually, which covers a period of four years. The 2022-2026 STIP identifies the following projects in Pondera County:

*Table 8.2 Pondera County Projects in the MDT STIP* (Montana Department of Transportation, 2023)

Fiscal Year	Project Name	Road	Project Scope
2026	Sollid Rd Bridge – 20 M E Conrad	S-218	Bridge Replacement
2023	Junction S-219 N&S	US-89	17.27 miles of chip seal
2025	Junction S-219 N&S	US-89	10.86 miles of chip seal
2026	SF189 Curve SW of Conrad	S-219	Safety Project
2023	Junction US 2-South	S417	16.52 miles of chip seal

#### 8.2. Water Supply

Pondera County does not currently operate any public water systems; however, public water systems exist in the City of Conrad and the Town of Valier, as well as the Brady County Water/Sewer District and the Tiber County Water District. There are also a number of water systems located in Colonies that are regulated as public water supply systems due to the population served. See Table 8.3 for all public water systems in Pondera County.

Location	Water Source	Population Served	Service Connections
City of Conrad	(1) Intake	2,500	1,247
Town of Valier	(5) Wells	452	338
Brady-Pondera County W&S District	Consecutive Connection from North Central MT Regional Water	144	73
Tiber-Pondera County Water District	(2) Intake	750	300
Birch Creek Colony	(3) Well	120	12
Kingsbury Colony	(2) Wells	120	15
Midway Colony	(2) Wells	92	10
New Miami Colony	(1) Well	130	6
Pondera Colony	(3) Wells	112	9

#### Table 8.3 Public Drinking Water Sources in Pondera County (SDWIS, 2023)

#### City of Conrad

The City water system is currently supplied by Lake Frances and treated by conventional filtration methods and chlorination (Pondera County Growth Policy Committee, 2011). Water storage is provided at the treatment plant and piped to Conrad, where it is distributed by gravity to approximately 2,500 users. The distribution system is primarily comprised of asbestos-concrete pipe and is in relatively good condition with no major upgrades anticipated.

#### Town of Valier

Water for the Town of Valier is currently supplied by six groundwater wells located within the Town, and water is stored in a 250,000-gallon elevated storage tank, which was installed in 2011. Additional improvements completed in 2011 include the addition of water meters, rehabilitation of an existing well, and the addition of controls to the system. The distribution system is comprised of asbestos-cement, cast iron and PVC piping.

#### Brady County Water/Sewer District

The unincorporated town of Brady is supplied water by the North Central Montana Regional Water Authority (NCMRWA). There are new water lines in Brady to support the NCMRWA; however, Brady is not currently served by NCMRWA. At this time, water for Brady is being supplied by Conrad water.

#### **Tiber County Water District**

The North Central Montana Regional Water Authority system is currently completed to the district; however, the District is yet unserved by the NCMRWA.

#### 8.3. Wastewater Collection and Treatment

Pondera County is not responsible for operating or maintaining any public wastewater system. Public wastewater treatment and collection systems are located in Conrad, Valier and Brady, while the remainder of the County utilizes individual septic systems that must be approved by the County Sanitarian. The Pondera County Sanitarian and the Montana Department of Environmental Quality (DEQ) must review any development with an area of less than 20 acres.

#### **City of Conrad**

The wastewater collection and treatment system in the City of Conrad is comprised of collection pipes, two lift stations, and the wastewater treatment plant. In 2002, a small amount of collection pipe was upgraded to PVC; however, the remainder of the system remains clay tile pipe or asbestos concrete pipe. The wastewater treatment plant was upgraded in the early 2010's to address issues with Montana DEQ discharge requirements and allow for future growth (Pondera County Growth Policy Committee, 2011). Upgrades to the lift station and the stormwater collection system are currently in process.

#### Town of Valier

The wastewater collection and treatment system in the Town of Valier received major upgrades in 2007, replacing sewer lines and manholes, and adding UV disinfection to the existing wastewater treatment plant (Pondera County Growth Policy Committee, 2011). The Town is currently in the design phase for upgrades to the system, including modifications to the lagoons and collection lines.

#### Brady-Pondera County Water & Sewer District

The Water & Sewer District serving the unincorporated town of Brad recently completed significant upgrades to the system, including the replacement of the collection system, placing new liners in the lagoons, and installing a solar-powered spray irrigation system. (Pondera County Growth Policy Committee, 2011).

#### 8.4. Solid Waste

The Northern Montana Joint Refuse Disposal District serves three north central Montana counties, including Pondera County. The landfill is located approximately nine miles north of Conrad on Highway 44 and is an unlined, Class II facility with significant expansion potential (Pondera County Growth Policy Committee, 2011). Montana DEQ recently completed an Environmental Assessment for the expansion of the facility, which would add 160 acres and 139 years of capacity to the landfill (Montana DEQ, 2019).

The City of Conrad collects solid waste from residents and transports it to the landfill. In the Town of Valier, a private contractor collects solid waste for transport to the landfill. Outside of city and town limits, solid waste collection sites are available for residents and are located in Brady, Conrad, Dupuyer and Valier.

Recycling facilities in Pondera County consist of multiple locations that collect cardboard, paper/ newspaper, and aluminum cans. In addition, a yearly E-Waste event is held to collect electronic equipment.

#### 8.5. Pondera County Courthouse

The Pondera County Courthouse was constructed in 1938 with funding from the Works Progress Administration (WPA) program created by President Roosevelt (Borgen, 1995). The Courthouse is home to a number of County Departments, including the County Commissioners, Clerk & Recorder, Treasurer, Superintendent of Schools, and County Attorney, just to name a few.

#### 8.6. Airport

Conrad Airport, located west of Conrad, is owned and operated by Pondera County. The airport does not provide commercial passenger services, but has fuel available to private aircraft, as well as hangars and tiedowns. The airport has two runways, one asphalt and one turf, both in poor condition (AirNav, 2023). Upgrades to the airport planned for 2024 include resurfacing the runway and aprons and installing new lights.

Pondera County also operates the Valier Airport, which is comprised of three turf runways, all in fair condition (AirNav, 2023). The airport does provide tiedowns, but no fuel services.

The nearest airport providing passenger service is in Great Falls, Montana, approximately 63 miles from Conrad. Private airstrips are located throughout the county, primarily serving the agricultural industry.

#### 8.7. Town Hall/Fire Hall/EMS

Pondera County owns the Community Center located in the City of Conrad.

As indicated in Section 7.1, fire protection in Pondera County is primarily provided by the Pondera County Rural Fire District, which is comprised of rural departments stationed in Brady, Conrad, Dupuyer and Valier. Pondera County owns the fire halls located in Brady, Dupuyer and Valier. The fire hall in Conrad is owned by the City of Conrad.

Pondera County owns the EMS facility and ambulances currently utilized by Logan Health. Logan Health leases the facility and ambulances from the county but is responsible for all staffing. In addition, the City of Conrad Volunteer Fire Department includes EMS services, which shares the ambulance barn with fire hall. The County is seeking grant funding for a new ambulance barn that will house EMS facilities.

#### 8.8. Cemetery

Pondera County is served by two Cemetery Boards, one in Conrad and one in Valier, that govern and manage the various cemeteries within the County. The Cemetery Boards are comprised of three trustees and a secretary. The Boards are responsible for supervising all activities within the cemeteries, such as setting rules and regulations.

The Cemetery Boards oversees two cemeteries within Pondera County, including Conrad and Valier. There are additional cemeteries within the County; however, they are primarily Hutterite Colony cemeteries or private families' plots.

#### 8.9. County/Town Shops

The primary site of the Pondera County Road and Bridge Department is in Conrad, with district shops located in Valier and Dupuyer. The City of Conrad and Town of Valier also maintain their own shops.

#### 8.10. Library

Pondera County is home to two joint city/county libraries, located in Conrad and Valier. The Conrad Public Library offers a number of programs for residents, including reading challenge and book club for adults, toddler time, story hour, kindergarten camp, and after school clubs for children. The library also offers services like public computers, internet and wifi, meeting areas, test proctoring, and notary services.

The Valier Public Library offers a large selection of books, as well as e-readers and audio books. Computers are also available and include connection to the internet.

#### 8.11. Community/Senior Centers

The Community / Senior Center located in the City of Conrad provides a number of services for local residents. Lunch is provided at the Center, or via Meals on Wheels, five days a week. They also manage the local transit service, which also runs five days a week, providing rides to medical appointments, shopping, or other destinations. The facility also acts as a community center, which can be rented to host private and public events.

The Valier Senior Center also provides meals, with delivery, five days a week to local residents.

#### 8.12. Future Need for Additional or Improved Public Facilities

The City of Conrad has a need to develop a project to upgrade their aging wastewater treatment plant, which is essential for population growth and retention.

Replacement of the Front Street Bridge, located in the City of Conrad but the responsibility of Pondera County, is a priority for the County. This bridge is in poor condition and undersized; therefore, replacement of the bridge would address public health and safety concerns, as well as help mitigate upstream flooding issues that regularly occur.

#### 8.13. Public Facilities Goals and Objectives

Goal 8.1			
Maintain and upgrade public infrastructure as needed to serve County residents of all ages, incomes, and special needs groups.			
Objectives	Actions		
Systematically plan and budget for capital improvements within the County, City, and Towns to efficiently maintain and upgrade public infrastructure as needed	Local government to develop a Comprehensive Capital Improvements Plan (CCIP) to identify needed infrastructure and facility projects.		
	Planning board to determine the long-term benefit of installing new infrastructure to new development in unincorporated areas.		
	Implement local guidelines that require studies that address impacts to county infrastructure that may occur as a result of new projects, such as wind farms, transmission lines, oil and gas projects, and major water transmission facilities.		
	Update local subdivision regulations and other planning documents to ensure that proposed developments are adequately served by infrastructure and that developers are responsible for some or all of the infrastructure extension and improvement costs.		
	Local government to coordinate regularly with the Montana Department of Transportation to advocate for state assistance in maintaining and improving county roads. The County is adverse to the installation of roundabouts and discourages their installation on roads within the county.		

Goal 8.2		
Provide residents of Pondera County with adequate drinking water resources.		
Objectives	Actions	
Implement policies and procedures that protect drinking water quality and quantity.	Work with the State of Montana Department of Environmental Quality (DEQ) to update all County water discharge permits.	

### 9. Natural Resources

Pondera County offers a diverse landscape from where the Rocky Mountain Front transitions into the Northern Great Plains. Abundant wildlife and natural landscapes are a common scenic view throughout the county. The climate is generally pleasant with sufficient growing seasons; however, trends of seasonal low precipitation and record droughts pose potential natural hazard risk to property and resources throughout the county. Pondera County, in coordination with local, State and Federal agencies, continues to develop and evolve management plans and policies that involve various aspects of the county's natural resources.

#### 9.1. Land Cover

Pondera County's land cover is approximately 55% agricultural land use and grassland systems, as seen in Table 9.1. Agricultural land cover consists of approximately 53.4% cultivated crops and 0.6% of pasture/hay fields throughout the county (Montana Natural Heritage Program, 2023). A majority of the agricultural land cover is on the eastern side of US Highway 89 and a majority of grasslands are on the western side of US Highway 89, rolling up to the forest and woodlands of the Rocky Mountain Front.

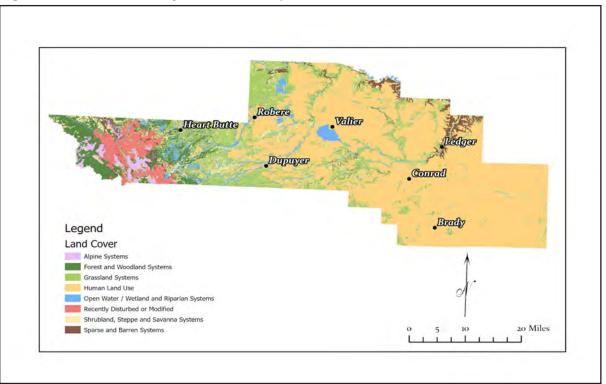
# *Table 9.1 Pondera County Landcover Ecological Systems* (Montana Natural Heritage Program, 2023)

Landcover Ecological System	Acres	Percent
Pondera County	1,049,832	
Human Land Use	581,398	55.4%
Agriculture	560,098	53.4%
Cultivated Crops	553,508	52.8%
Pasture/Hay*	6,590	0.6%
Developed	21,114	2.0%
Grasslands Systems	233,083	22%
Forest and Woodland Systems	49,917	4.8%
Recently Disturbed or Modified	91,339	8.7%
Wetland and Riparian Systems	44,348	4.2%
Shrubland, Steppe and Savanna Systems	30,875	2.9%
Alpine Systems	5,612	0.5%
Sparse and Barren Systems	13,243	1.3%

\*Note from Montana Natural Heritage Program "Generally speaking, alfalfa grown with center-pivot irrigation will be classified as "Cultivated Crops" rather than "Pasture/Hay".

Spruce, Douglas-fir, lodgepole pine, limber pine, and subalpine fir are the common characteristics found in Pondera County's forest and woodland systems, located in the western part of the county, and the undergrowth of these spruce and fir forests supports a diverse stand of forbs and shrubs. As seen in the Pondera County Landcover map (Figure 9.1) large patches of recently disturbed or modified systems can be found in the Rocky Mountains. This is due to major disturbances such as blowdowns from weather storms, previous wildland fires, and insect outbreaks such as the spruce budworm, mountain pine beetle, Douglas fir beetle and grasshoppers.





As the Rocky Mountains transition into the western edge of the Great Plains as foothills and upland meadows, a variety of perennial bunch grasses, forbs, and shrubs cover the landscape. The western wheatgrass begins to emerge as the dominant species as the landscape transitions into lowland prairie. The growing season is 60 to 110 days with an annual precipitation of 13-21 inches, allowing for a large variety of mid and short grasses mixed with cultivated crops (USDA NRCS, 2023). Because of the productivity of the area's climate and soil, it is common for non-native and noxious weeds to be widespread.

The spread of noxious weeds is a major concern for residents of Pondera County as they threaten rangelands, croplands, and recreation lands. Montana has 35 listed noxious weeds and five regulated plants, according to the Montana State Noxious Weed List (Montana Department of Agriculture, 2017). Highway corridors and waterways such as the Marias and Teton Rivers, and irrigation ditches contribute to the spread of noxious weeds throughout the county. Pondera County is active in collaborations with various agencies and organizations for effective weed control management.

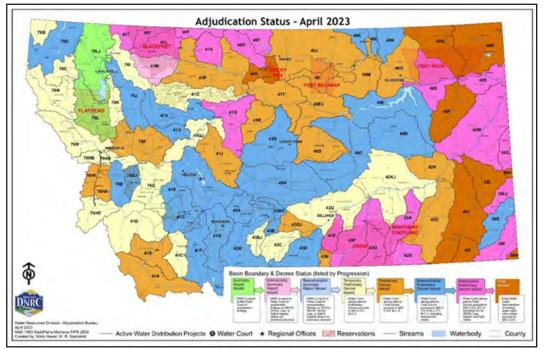
#### 9.2. Rivers, Streams, Lakes, Wetlands, and Watersheds

Pondera County consists of five subbasin watersheds: Marias, Two Medicine, Milk River, and Birch Creek (USDA NRCS, 2023). The significant waterways such as Dupuyer Creek, Badger Creek, and Pondera Coulee eventually flow into the Marias River. There is approximately 6,150 acres of open water in Pondera County, with Lake Frances and Alkali Lake being the two largest bodies of water (Montana Natural Heritage Program, 2023). Swift Reservoir, Mitten Lake and Horn Lake are among other significant lakes/reservoirs in Pondera County, and numerous swamps and marshes provide recreational, ecological, and developmental importance. Because of the diverse importance of the waterbodies in the county and region, many efforts from organizations and agencies tackle to address water quality and quantity issues.

The Montana Department of Natural Resources & Conservation (DNRC) Stream Gage Program operates surface water, groundwater, and reservoir monitoring locations across the State of Montana in an effort to provide accurate real-time measurements of streamflow to assist with water management and distribution. According to the DNRC Stream Gage Program, Pondera County currently has no active DNRC or USGS Gages (Montana DNRC, 2023).

The Montana Water Adjudication Program assists local governments with water rights claims and examines all claims pursuant to Supreme Court rules, providing a summary report to the Montana Water Court on each of the water basins in the State (Montana DNRC, 2023). An updated map of the Adjudication Status of water basins in Montana is in Figure 9.2.

#### Figure 9.2 State of Montana Water Basin Adjudication Status (Montana DNRC, 2023)



#### 9.3. Fish and Wildlife

Pondera County landscape provides a diversity of habitat for fish and wildlife from the alpine peaks of the Rocky Mountain Front to the terrace and prairie of the Great Plains. The western portion of Pondera County is managed by the Helena-Lewis and Clark National Forest and is recognized for exceptional wildlife habitats of big game such as bear, deer, elk, moose, and more. In addition to the National Forest, Pondera County contains a portion of the Marias River Wildlife Management Area.

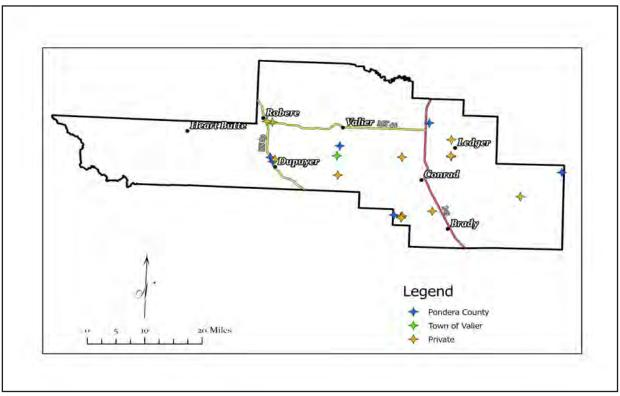
There are 83 species of mammals, nearly 400 species of birds, 52 species of fish, 10 species of reptiles, and nine species of amphibians that inhabit areas throughout Pondera County (Montana Natural Heritage Program, 2023). With an abundant diversity of species and ample habitat areas, some mammal and bird species are listed on the Federal endangered and threatened species list. Those species include the Pallid Sturgeon, the Grizzly Bear, a shorebird known as the Piping Plover, and the Canada Lynx (USFWS, 2023).

Pondera County is among other counties within Montana which have a unique relationship between wildlife and humans. One primary topic concerns the increasing conflicts between county residents and grizzly bears. With sparse and concentrated development within proximity to wildlife habitats, the importance of planning and management is critical for the safety of county residents, protecting their livelihoods, and ensuring wildlife remain an important feature of the County.

#### 9.4. Sand and Gravel Resources

Opencut mining sites allow the extraction of bentonite, clay, scoria, soil materials, peat, sand, or gravel. Pondera County is abundant in the important natural resource of sand and gravel deposits, providing a foundation to infrastructure of buildings, roads, and bridges. Currently Montana DEQ has permitted 20 opencut mining sites in Pondera County, of which six sites are operated by the Pondera County Road Department and one is operated by the Town of Valier, as seen in Figure 9.3. Access and spatial distance of local gravel resources is important in reducing the cost of transporting and process fees for the overall cost of development. The potential for local extraction of sand and gravel resources influences the overall economic climate, supporting jobs and supplying local construction industries.

#### Figure 9.3 Pondera County Opencut Mining Sites



#### 9.5. Wildland-Urban Interface

The Wildland-Urban Interface (WUI) is defined by Montana Code Annotated (MCA) 76.13.102 as "the line, area, or zone where structures and other human development meet or intermingle with undeveloped wildland or vegetative fuels."

The Montana Legislature established the State's wildfire policy, which requires growth policies to include an evaluation of potential wildland fire. The County's 2007 Community Wildfire Protection Plan (CWPP) notes that it should not be assumed that just because an area is not identified as being within the WUI, there is no wildland fire risk. The CWPP planning committee identified a number of action items to address WUI Safety and Policy. High priority items included (Pondera CWPP Committee, 2007):

- Develop County policy concerning building materials used in high-risk WUI areas on existing structures and new construction.
- Develop a policy to enforce burning permits and fire restriction throughout the county.
- Develop policy on adoption of International Fire Code.
- Begin making formal requests to Rocky Boy's North Center Montana Regional Water System
  planning board to include hydrants at strategic points along the main water line.
- Adopt stringent regulations to insure fire-safe development of rural subdivisions.



Pondera County and other agencies have been proactive in creating plans and polices for emergency preparedness as it relates to wildland fire. The Montana Regional Hazard Mitigation Program is currently completing Hazard Mitigation Plans for each of three regions identified for the State. Pondera County is located in the Central Region and is one of 13 Montana counties and two Tribal Nations included in the Plan, which is currently in draft form. Portions of the Regional Hazard Mitigation Plan and the Pondera County CWPP can be found in Appendix X. Additional plans that are available to assist in wildfire emergencies include:

- 2011 Rocky Mountain Ranger District Emergency Plan for the National Forest Service, which includes a six-mile buffer along the Forest Service boundary into private lands.
- State of Montana Cooperative Fire Management Plan, which establishes a basic level of wildfire protection to all county property that is not covered by a wildland fire protection district or under the protection of a municipality or federal agency.
- Weed plan included with any gravel permitting in the county during reclamation and with new pits/permitting process.

Wildland fire season in Montana and Pondera County is generally July to September, with the potential in spring based on prescribed burns, and fire severity or behaviors is simplified by three components: fuels, topography, and weather. Since 2000, two fires in Pondera County have resulted in FEMA declared disasters, one in August 2000 and one in September 2017 (WSP, 2023). With recent trends of high drought levels, variability of ignitions and proximity to large amount of National Forest lands, the level of fire hazard in wildland-urban interfaces is moderate to high and poses a great risk to life and property. However, for parts of the county in the plains with sparse development, the threat to life and property is low to moderate. A wildfire risk analysis completed for the Central Montana Regional Hazard Mitigation Plan found that 85% of residents in Pondera County reside in areas identified with high, very high, or extreme wildfire risk (WSP, 2023). See Table 9.2 below:

At Risk Rating	Jurisdiction	Improved Parcels	Improved Value	Content Value	Total Value	Population
At Risk	Blackfeet Tribe	2	\$175,600	\$87,800	\$263,400	6
to Extreme	City of Conrad	11	\$864,254	\$450,832	\$1,315,086	28
Wildfire	Pondera County	12	\$752,982	\$376,491	\$1,129,473	33
Hazards	Total	25	\$1,792,836	\$915,123	\$2,707,959	66
At Risk	Blackfeet Tribe	4	\$512,500	\$390,170	\$902,670	3
to Very High	City of Conrad	1,015	\$146,499,192	\$86,900,012	\$233,399,204	2,703
Wildfire	City of Valier	345	\$34,243,461	\$18,055,583	\$52,299,044	916
Hazards	Pondera County	218	\$23,053,389	\$18,294,235	\$41,347,624	553
	Total	1,582	\$204,308,542	\$123,640,000	\$327,948,542	4,175
At Risk	Blackfeet Tribe	8	\$1,592,180	\$1,592,180	\$3,184,360	0
to High Wildfire	City of Conrad	18	\$4,579,345	\$3,177,363	\$7,756,708	47
Hazards	City of Valier	1	\$23,450	\$11,725	\$35,175	3
	Pondera County	359	\$63,932,855	\$49,837,383	\$113,770,238	523
	Total	386	\$70,127,830	\$54,618,650	\$124,746,480	572
	Grand Total	1,993	\$276,229,208	\$179,173,773	\$455,402,981	4,813

#### Table 9.2 Pondera County Parcels at Risk to Wildfire (WSP, 2023)

The Hazard Mitigation plan outlines a number of goals and mitigation measures the County can use to diminish the impacts of wildfire, including (WSP, 2023):

- Goal 1: Reduce impacts to people, property, the environment, and the economy from hazards.
- Goal 2: Protect community lifelines and critical infrastructure to ensure the continuity of essential services.
- Goal 3: Increase public awareness and participation in hazard mitigation.
- Goal 4: Sustain and enhance jurisdictional capabilities to enact mitigation activities.
- Goal 5: Integrate hazard mitigation into other plans, processes, and regulations.
- Goal 6: Promote regional cooperation and leverage partnerships in mitigation solutions where possible.

#### 9.6. Mining

Records from the Montana Bureau of Mines and Geology (MBMG) indicate deposits known as areas of bituminous coal deposits; however, the deposits are small and not viable economically for extraction on a commercial scale (MBMG, 2023). Small amounts of titanium, iron, and zircon have been produced in the area.

#### 9.7. Energy

Currently, there are 204 active, producing oil and gas wells in Pondera County, according to the Montana Board of Oil and Gas Conservation (MBOGC, 2023). Records of oil and gas production have been kept by the MBOGC since 1986, which was the year of peak oil and gas production, with oil production above 375,000 bbls (billion barrels) and gas production above 652,000 mcf (1 mcf = 1,000 cubic feet). After 1986, oil production steadily declined to 85,174 bbls and gas production declined to 62,209 mcf in 2022 (MBOGC, 2023).

Year	Oil (bbls)	Natural Gas (mcf)			
2010	131,349	279,590			
2011	131,628	242,191			
2012	141,246	207,850			
2013	135,597	198,278			
2014	130,577	176,981			
2015	123,071	173,661			
2016	110,590	128,625			
2017	103,317	94,984			
2018	98,074	52,601			
2019	92,899	37,395			
2020	78,524	64,047			
2021	80,275	63,712			
2022	85,174	96,135			

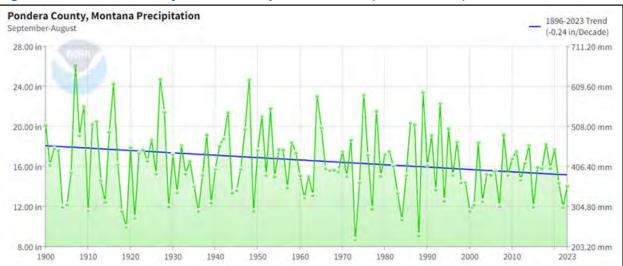
#### Table 9.3 Pondera County Oil and Gas Production (MBOGC, 2023)

According to the Montana Natural Resource Information System, wind speeds in Pondera County can range from less than 12 mph to over 19.5 mph, with the highest wind speeds generally located along the Rocky Mountain Front. The Montana DEQ website does not currently show any existing or proposed wind farms in Pondera County.

#### 9.8. Climate and Soils

Pondera County generally experiences warm summers with average temperatures of 70 degrees Fahrenheit with limited extreme temperatures variance, generally not exceeding 90 degrees Fahrenheit. Winter months in the plains often experience Arctic cold air with lows reaching in the teens between December and February. Frequently these Arctic systems can be interrupted by Chinook winds producing warming temperatures with relatively clear and sunny winter weather.

Precipitation in Pondera County ranges from 10-20 inches annually, with the highest amounts generally occurring in May and June (NOAA, 2023). Figure 9.4 shows annual precipitation amounts in Pondera County, starting in 1900 and clearly showing a downward trend in annual precipitation rates.



#### Figure 9.4 Pondera County Annual Precipitation Rates (NOAA, 2023)

The range of precipitation can be substantial from November to May. The Sun-Teton-Marias River Basin median snow water equivalent (SWE) is approximately 17 inches from 1979- to current, with a maximum up to 32 inches of SWE. SWE represents the depth of water in the snowpack if the snowpack were to melt. Snowpack is critical for spring run-off, generally starting mid-April, replenishing streams and reservoirs throughout the county (USDA NRCS, 2023). Pondera County is currently considered in a season of severe drought, with the extreme western edge of the county in extreme drought (NOAA, 2023).

According to the NRCS Long Range Plan for Pondera County, soil in the County was primarily formed from glacial till or glacial outwash material, with the remainder of the soil formed from weathered from limestone, mudstone, sandstone, shale, or siltstone (Conrad NRCS, 2023). The USDA NRCS prepared a soil survey for Pondera County and surrounding areas, which provides the acreage and extent of each of the soil types found in Pondera County, along with detailed maps showing the location of soil types. This survey can be found on the NRCS Web Soil Survey website (Web Soil Survey (usda.gov).

#### 9.9. Future Projections

Land cover is not anticipated to change in the future and Pondera County will continue to foster current production of its natural resources. The variability of climate and natural hazards will always pose a risk to natural resources and property. Nevertheless, with ongoing efforts of coordination with various agencies, the county has planned for protection of its natural resources and assessment of natural hazards. Pondera County will continue to cherish traditions and protect all its natural resources, local customs, and the private property rights of their residents.

#### 9.10. Natural Resources Goals and Objectives

Goal 9.1		
Preserve the high quality of life and natural heritage of Pondera County.		
Objectives	Actions	
Protect the high quality of life and natural heritage of Pondera County, such as wildlife, scenic vistas, clean air and cultural resources.	Local government to enforce the design, construction and permitting regulations adopted by local, state and federal agencies that protect air quality and other natural or cultural resources. Local government to utilize maps and information that identify areas of sensitive lands and lands with high natural resource value to inform their decisions.	
	Local government to work with existing agencies to discourage development in areas with high natural resource value such as wildlife habitat and migration corridors, scenic areas, and archeological sites.	

## 10. Recreational Access

#### 10.1. Access Sites

Pondera County has many recreational opportunities such as hunting, fishing, and hiking, along with cultural and historical sites. Public Land access is scattered throughout the county, commonly as Montana State Lands or National Forest Service Lands. Most of the Montana State Lands provide public access and allow for hunting opportunities. The National Forest Service lands also offer extensive recreational opportunities.

The Helena-Lewis & Clark National Forest encompasses 10% of land in the county, providing access to the vastness of the Rocky Mountain Front and a portion of the Bob Marshall Wilderness. The Forest Service manages approximately 107,346 acres in the county, offering one established campsite and one trailhead. Winter months in the Rocky Mountain Front deliver excellent snowmobiling, cross-country skiing and snow-shoeing opportunities.

Other than the Forest Service, nearly 61,000 acres of public land, including BLM lands, provide diverse recreational activities within federal and state managed lands. Wildlife viewing and hunting sites are available throughout the county at the Marias River Wildlife Management Area (WMA) and one Fishing Access Site at Lake Frances. The Marias River WMA was established in 2009 and includes 14-miles of undeveloped land along the Marias River.

Pondera County offers exceptional historical and cultural sites throughout the unique geological landscape. The Conrad Transportation and Historical Museum collects and preserves artifacts and information illustrate how Pondera County and the region was settled.

#### **10.2. Local Recreational Facilities**

#### **City of Conrad**

Conrad has a variety of recreational facilities that support varied outdoor interests. These include:

- 9-hole golf course
- Swimming pool
- Baseball complex
- Bowling alley
- Health club
- Theater group
- Movie theater
- Shooting range, with indoor targets, small bore, archery
- Civic Center
- City parks
- Walking path
- Pondera Rec Association

#### Valier

Valier recreational facilities include the campground and boat access on Lake Frances, Civic Center (senior center), and two town parks.

#### **10.3. Future Projections**

The use of land managed by state and federal agencies will continue to increase due to the popularity of outdoor recreation, changes in regulations, and wildlife management. These issues may create management challenges for agencies, given that any management changes often take an excessive amount of time due to required public processes and conflicts related to public land access.

### 10.4. Recreational Access Goals and Objectives

Goal 10.1				
Preserve the high quality of life and natural heritage of Pondera County.				
Objectives	Actions			
Retain natural outdoor areas for recreational	Local government to work with local, state and federal agencies to maintain access to public lands and support new access opportunities.			
opportunities, wildlife habitat, hunting and fishing, and tourism.	Work with the County Weed Department to control the spread of noxious weeds and reduce areas of noxious weeds, particularly in the Swift Reservoir area.			
Goal 10.2				
Enhance the recreational	opportunities for residents and visitors to Pondera County.			
Objectives	Actions			
Encourage the development of	Continue to expand the existing walking path network located in and around the City of Conrad.			
new recreational opportunities and the maintenance of existing recreational opportunities.	Support additional specialized recreational facilities, such as tennis courts, pickle ball courts, frisbee golf, etc.			

## **11.** Coordination with Local Jurisdictions and Agencies

#### 11.1. County/City/Town Coordination

Section 76-1-601(3)(g) MCA requires that a growth policy include a statement concerning how local governments will cooperate with other jurisdictional entities in implementing its growth policy. The City of Conrad and the Town of Valier have their own Growth Policies; therefore, those documents are implemented as separate policy statements but have been considered with the development of this policy.

The Pondera County Planning Board is comprised of one member each from the City of Conrad, Town of Valier, Dupuyer, Brady and Rural Pondera County. Members of the planning board are appointed by the County Commission. The County Planning Board has duties and responsibilities described in by-laws that outline the relationship of the Board to the respective governing bodies, meetings, membership, powers, and duties including their relationship with Planning Staff. In addition, this board is responsible for developing a Growth Policy for their jurisdiction.

Per the Pondera County 2013 Subdivision Regulations, when a proposed subdivision lies within one mile of a third-class city or town, within two miles of a second-class city or within three miles of a first-class city, the county governing body must submit the preliminary plat to the city or town governing body or its designated agent for review and comment. City/Town classifications are determined by the population of the municipality. A first-class town has a population of over 5,000, second-class has population between 500 and 5,000 and, a third-class town has under 500 people. If a proposed subdivision lies partly within an incorporated city or town, the preliminary plat must be submitted to, and approved by, both the city or town and the county governing bodies. When a proposed subdivision is to be annexed into any incorporated city or town, the governing bodies shall coordinate the subdivision review process and annexation procedures whenever possible.

Local Entity	Coordination Effort
School Districts	Coordination for new subdivisions, shared use facilities, and youth leadership programs.
Economic Development Agencies & Non-Profit Organizations	Regular updates, information sharing, and partnering on economic development efforts by agencies such as Sweetgrass Development, OpportunityLink, and Chambers of Commerce.
Irrigation Districts	Pondera Canal and Reservoir Company. Information sharing, notification of pending development reviews, invitation of input on land development regulations.
Fire Districts	Coordination through the County DES. Notification of pending development reviews and invitation of input on land development regulations.
Utilities	Information sharing, notification of pending development reviews, invitation of input on land development regulations with Northwestern Energy, Sun River Electric Coop, 3 Rivers Telephone, Water Districts, and Solid Waste providers.

#### Table 11.1 Local Entities Coordinated with During Subdivision Review

#### **11.2. State and Federal Agencies**

State and Federal agencies have the potential to impact resources and influence the use and development of land in Pondera County. Agencies including the BLM, USFS, DNRC, USFWS, and FWP occupy approximately 16% of the land in the county (see Land Use Section of this document).

The Pondera County Long Range Plan, authored by the USDA NRCS Conrad Field Office, identifies a mission to "work with partners organizations and agricultural operators to identify and focus efforts to address economically feasible resource concerns with the highest need". In addition to the NRCS, partners in the document included the U.S. Fish and Wildlife Service and the Pondera County Conservation District.

**Government Entity Coordination Effort** Helena - Lewis & Clark Land Management Plan was updated in 2021. Cooperation between the NF and county entities is a National Forest goal throughout many areas of forestwide direction. Wetlands, hazardous waste, information sharing, and **U.S. Environmental** Protection Agency distribution of educational materials. Bureau of Land Management BLM manages large sections of land in the county and provides recreational access within the county. Coordination of public land management, including hazard mitigation is critical to the agencies relationship with the County. Information sharing, public participation, coordinated State of Montana Agencies review processes with the following agencies: DEQ: review water and sewer systems, • permitting and compliance, hazardous waste and solid waste regulations, water and air guality. FWP. management of wildlife preserves in Pondera County. MDT: maintain state highways within Pondera County. DNRC: water rights and groundwater issues, floodplain management.

Additional intergovernmental coordination is described below.

Table 11.2 Government Entities Coordinated with During Subdivision Review

### 12. Implementation Plan

Implementing a strategy for reaching the goals and objectives stated in the Growth Policy is critical to making the document a useful tool for planning the future of Pondera County. There are a variety of tools that can be used for implementation, which include regulatory and policy tools, available funding or fiscal tools, and training or educational tools that County government can use. This section lists implementation tools including a mandatory statement by State Law describing how the governing body will review subdivisions within the County. All other tools are contained herein for informational purposes only.

In this section a plan for future review and update of this Growth Policy is also stated.

Finally, an action plan is outlined based on the goals and objectives set for each of the required elements of 76-1-601 through 76-1-606, Montana Code Annotated (MCA) contained in this Growth Policy. The action plan assigns a timeframe to follow through on implementation.

#### 12.1. Regulatory Tools

#### Local Review of Subdivisions

Subdivision regulations control the creation of new lots by imposing design and infrastructure standards and by establishing procedures for local government and public review. Regulating the division of land ensures that the development has appropriate services and does not adversely affect resources. Because of the possibility for adverse effects on resources, subdivisions will be reviewed for compliance with the Pondera County Growth Policy as well as compliance with subdivision regulations adopted by the County. As with all regulatory tools, subdivision regulations are most effective with consistent use.

As per §76-3-501 et. Seq. MCA, which requires local government to establish subdivision regulations and outlines the minimum requirements for those regulations, the County completed the process of updating regulations in 2013 and is planning another update following the 2023 Montana Legislative Session.

As per §76-3-608(3)(a), MCA, the governing body must review proposed subdivisions considering the effect on the following review criteria:

- Agriculture;
- Agricultural water user facilities;
- The natural environment;
- Wildlife;
- Wildlife habitat;
- Local services, and;
- Public health and safety.

Pondera County Subdivision Regulations that describe each of these criteria, as well as the subdivision evaluation process and requirements for public review, were last adopted in 2016 and are available in their entirety at the Pondera County Clerk & Recorder's Office.

The City of Conrad has subdivision regulations that were adopted October 20, 2015 with an effective date of November 20, 2015. These regulations govern the subdivision of land within the City of Conrad and are available in their entirety at the City office and on the City website (<u>Departments – City of</u> <u>Conrad</u>). A plan for updating Subdivision Regulations is in place following changes made during the 2023 Legislative Session.

The Town of Valier does not currently have subdivision regulations.

#### Zoning

Pondera County does not currently have Zoning Regulations in place. However, zoning is a commonly used tool for implementing land use policy. Zoning describes the control by authority of the use of land and the buildings that may be placed there. Areas of land are divided by appropriate authorities into zones within which various uses are permitted.

The City of Conrad utilizes zoning, with the primary purpose of ensuring "the orderly development of land uses within the city and adjacent territory within one mile of the corporate limits, by providing a legal arrangement of streets in relation to other existing and planned streets, to comply and support the growth policy, to protect the public health, safety and welfare of city residents, and to provide for adequate and convenient open spaces for traffic, utilities, recreation and to avoid congestion of population" (City of Conrad, 2015). Zoning regulations for the City can be accessed through the City's website via their Municipal Code: <u>CHAPTER 1 ZONING CODE (amlegal.com</u>). Conrad Zoning Districts include the following:

- Single Family Residential
- Multi-Family Residential
- Mobile/Manufactured Home Residential
- General Commercial
- Neighborhood Commercial
- Light Manufacturing
- Manufacturing and Industrial
- Planned Unit Development

Zoning permits are required in Conrad for new homes and business construction, additions, fences, signs, etc. and approval must be received from the City Office before any work can begin.

The Town of Valier also employs a zoning ordinance, which divides the town into commercial, industrial, and residential categories. There is also a large portion of town that is not zoned but is primarily airport land.

In addition to the more traditional form of zoning, jurisdictions have explored other zoning approaches that can be used to regulate development of property. Some of these alternatives are described below.

#### **Development Design Standards**

Development design standards include site and building design standards adopted in zoning regulations. These standards are generally adopted with the intent of preserving and enhancing community character. State law supports the use of design standards if they are objective, reasonable, and applied uniformly throughout a community. Considerations for implementing design standards should include the level of administrative review required and the potential for increased development costs.

#### Agricultural Zoning

Agricultural zoning is commonly used to restrict land uses to resource extraction and production activities. Other agricultural protection zoning mechanisms include voluntary agricultural districts, agricultural area buffers, area-based zoning or density zoning, fixed area-based allowance zoning and sliding scale area-based allowance zoning.

#### Interim/Emergency Zoning

Interim zoning is specifically authorized in State law. It is a temporary land use control that expires unless replaced with permanent regulations. Interim zoning means a temporary emergency zoning that is conducted while the local government makes revisions to existing zoning ordinances or creates and adopts a final zoning plan or zoning ordinance or addresses some other local policy issue in the state. It helps to preserve the status quo or at least to limit the extent of change that can occur from zoning activities. It is also called stopgap zoning. Emergency zoning may be put in place by the County Commissioners.

#### Decay Ordinance

Decay ordinances are enacted to protect the general public from decaying structures that are deemed unsafe and uninhabitable by a building official. Chapter 5 of the City of Conrad Code of Ordinances regulates Nuisances for health and sanitation purposes. The regulation includes anti-litter regulations and requirements for disposal of noxious material, and abatement of nuisance weeds (City of Conrad, 2022).

#### Floodplain Regulations

Pondera County has adopted Floodplain Hazard Management Regulations in an effort to promote public health, safety and general welfare of County residents and minimize public and private losses due to flood conditions in Regulated Flood Hazard Areas. Floodplain regulations restrict development in areas within the 100-year floodplain of a watercourse in order to protect the watercourses and their flood storage areas, as well as the public health, safety, and welfare.

The City of Conrad and Town of Valier both separately maintain and enforce floodplain regulations.

#### **Considerations for Regulatory Enforcement**

Regulatory or code enforcement programs ensure that property owners comply with a jurisdiction's land use regulations. The County Planner or City/Town representatives will receive complaints and forward them to the planning board for consideration. The Planning Board will make recommendations to the County/City/Town Commissioners/Councilmembers.

The Montana DEQ's Brownfields Program works to address Brownfields sites across the state, proving both technical and financial knowledge on the assessment and cleanup process. There are numerous grants available through the U.S. Environmental Protection Agency to assist with environmental assessments, cleanup, and job training activities.

#### 12.2. Fiscal Tools

#### **Capital Improvement Program**

A Comprehensive Capital Improvements Plan (CCIP) is used as a budgeting and financial tool by the County to establish long term goals for maintaining, improving, or building new public facilities. The document identifies specific projects, costs, priorities, timetables, and funding sources, and includes all public facilities owned or maintained by the local government. The importance of a CIP for land use planning is the critical connection between where and when infrastructure is provided and what the desired land use pattern is for a community or neighborhood. It is recommended that a full CCIP be prepared every 10 years at a minimum to include a full study of the capital needs of the county/city/ town.

#### Impact Fees

Impact fees are charged to a developer by local government at the time of development or building permit review to pay for the impacts of new development on off-site capital facilities such as public sewer, roads, fire, or emergency services. Developing a fair and equitable impact fee program can be complex and often requires local governments to obtain outside assistance. Developers or applicants should expect a comprehensive review of long-term costs to the county/city/town.

#### State and Federal Grants or Loans

Grant programs are a key means of implementing public policy regarding affordable and accessible housing, infrastructure extension, economic development, historic preservation, health and human services, crime victim assistance, environmental remediation, and provision of support to low- and moderate-income households and special needs populations. Acquisition and administration of grants for use by the County includes applying for and complying with the requirements of grant contracts; conducting needs assessments and program evaluations; coordinating community responses to identified needs; and seeking resources for the purpose of addressing a variety of community development issues.

Local entities may also play a role in the acquisition of state and federal grants for non-profit organizations. This may include sponsorship and/or assistance with grant writing and administration and providing technical assistance and direct service program administration. Involving local nonprofit organizations in needs assessment and other county planning activities may provide a valuable partnership for addressing community development issues.

Grant and loan opportunities commonly used by local governments include:

- Montana Coal Endowment Program (MCEP): planning and construction grants for infrastructure including bridges, water systems, and wastewater systems, solid waste management, and storm water management.
- Community Development Block Grant (CDBG) Program: planning and construction grants for infrastructure, public facilities, housing, and economic development. CDBG eligibility for construction grants is tied to the benefit the projects will provide for low to moderate income individuals.
- Department of Natural Resources and Conservation (DNRC) Renewable Resource Grant and Loan (RRGL) Program: planning and construction grants for public facility projects including drinking water, wastewater and solid waste development and improvement projects. Other renewable resource projects that have been funded include irrigation rehabilitation, dam repair, soil and water conservation and forest enhancement.
- MDT Transportation Alternatives (TA): grants to improve access to alternative transportation routes along Montana's highways. This can include sidewalks, trails, community gateway features, lighting, and historic rehabilitation.
- USDA Rural Development (RD): planning and construction loans and grants for communities with fewer than 10,000 people. Grant amounts are dependent on Median Household Income.
- State Revolving Fund (SRF): low interest loans used to maintain and improve drinking water systems and water pollution control projects.
- Land and Water Conservation Fund (LWCF): grant program that provides funding for increased public access to and protection for federal public lands and waters.

#### Tax Increment Financing and Targeted Economic Development Districts

Tax Increment Financing (TIF) is an important fiscal tool that allows jurisdictions to finance certain kinds of development costs within a Targeted Economic Development (TED) District.

#### 12.3. Growth Policy Timeframe

#### Annual Review

The Pondera County Planning Board will review the Growth Policy on an annual basis and provide a Status Report to the County Commissioners. The Status Report will include:

- Status of goals, objective and actions suggested in the Growth Policy.
- Recommendation/assessment of goals to be addressed in the following year.
- Evaluation of need to revise the Growth Policy.

#### Conditions for Revising the Growth Policy

This Growth Policy is based on existing conditions and anticipated future conditions. It is impossible to project every potential scenario and, therefore, the policy needs to be flexible to accommodate future issues. The Planning Board will review the Growth Policy and determine if changes are needed under the following conditions:

- Major proposed actions made outside of County authority with potential to significantly affect implementation of the stated goals, policies, and strategies in this growth policy.
- Any actions that might affect the health, safety, and welfare of citizens that were inadequately addressed in the growth policy.
- New development proposals not provided for in the plan.

- Priorities that need to be reassessed to take advantage of new opportunities such as grants, • partnerships, and State and Federal programs.
- Additional public input suggesting the need for changes. •
- •
- Changes in state law regarding growth policies. Court cases and/or litigation that set legal precedent in Montana for growth policies.
- Individual neighborhood plans developed in accordance with state law (76-1-601) that are mandated as amendments to the current growth policy.
- Planning Board evaluation of implementation measures and progress, and determination • that modifications would enhance the effectiveness of the growth policy.

#### Process for Revising the Growth Policy

County Commissioners will be notified in writing by the Planning Board prior to commencing work on the revision.

The Planning Board will follow the process outlined in State Law (MCA 76-1-602 through 76-1-603) for adopting a Growth Policy to provide revisions. The Board will conduct a public meeting on the revisions prior to making their recommendation to the County Commission for adoption. The County Commission will follow the provisions of State Law (MCA 76-1-604) to adopt, revise, or reject the changes to the Growth Policy.

#### 12.4. Action Plan

The Action Plan is a matrix intended as a snapshot of the Goals and Objectives outlined in the Growth Policy. It defines each goal and objective and sets a timeframe for accomplishment. For future tracking, additional columns are added for regulations used in implementation, funding sources, and date completed.

Timeframe is limited to:

- Ongoing or Ongoing as Opportunities Arise indicates something the county or other • entities are already involved in or are encouraged to become involved in as circumstances, funding, or other opportunities arise.
- Near term (1-5 years)
- Mid-term (5-10 years)
- Long term (<10 years)

#### Pondera County Growth Policy Implementation Plan

The implementation plan includes goals, objectives, an action plan, and a timeframe in which the community is planning to accomplish the defined objectives and actions. The following definitions apply:

Goal (Eby, 2022) – a desired outcome or result. A goal requires conceptual thinking and should align with the community's vision for its future. Goals are unspecific and are difficult to measure – they are broad in scope. Some may be feasible but are often aspirational. Goals give the team a vision, focus, and a sense of purpose.

Objective (Eby, 2022) – specific actions to move toward a common goal. Objectives require strategic thinking, problem-solving, and creativity. They are specific, tangible, and easy to measure and quantify. Objectives are achievable, allowing communities to make progress toward achieving goals.

Action – identifiable projects and steps to achieve objectives. The action plan assigns people and resources that can help carry out the projects and steps.

Timeframe – An ongoing action is an activity the community is currently doing that the Growth Policy encourages it to continue to do. Near term is within one year, Mid-term within 5 years, Long-term is an objective that will likely take more than 5 years to accomplish.

The plan should be reviewed and updated on a yearly basis and actions and timeframes should be adjusted accordingly. Any accomplishments should be celebrated.

Goal	Objective	Action (include resources and who is responsible)	Timeframe (Ongoing, Near term, Mid-term, Long-term)	Date Accomplished
Population				
Sustainable population growth that provides a base to support businesses and schools at a rate that local government can maintain.	Retain current levels of population and plan for 1% to 2% annual growth.	Planning board to coordinate with public infrastructure policies and procedures to support development growth.	Ongoing	
		County leaders to support efforts by the Chambers of Commerce and other entities to market quality-of-life factors to attract new residents.	Ongoing	
Identify areas in Pondera County that are desirable for growth and target capital improvements for these areas.	Encourage high- density in-fill multi- family developments in and near town centers and cities to prevent urban sprawl and preserve open space and agricultural land.	Planning board ensures that the County Subdivision Regulations allow high- density in-fill and multi- family developments.	Ongoing	

Goal	Objective	Action (include resources and who is responsible)	Timeframe (Ongoing, Near term, Mid-term, Long-term)	Date Accomplished
		Incorporated cities and towns utilize Subdivision and Zoning Regulations to encourage high-density in-fill and multi-family developments.	Ongoing	
		Cities and towns seek to provide adequate infrastructure (water, sewer, storm) in areas suitable for growth. This may include acquisition of funding for projects.	Ongoing	
Provide the means to maintain the current population and attract new residents that represent the future of the community.	Maintain and improve infrastructure and services that support older adults or retirees and allow them to remain in the community.	Support housing development and upgrades that provide accessible and attractive housing options for seniors utilizing funding from sources that may include CDBG, HOME, Rural Development.	Ongoing	
		Work with SEDC to encourage business and services for older adults (i.e., healthcare, and social centers). Utilize funding from sources that may include CDBG and Rural Development.	Long-term	
	Improve services and infrastructure that encourage young adults and families to remain in or relocate to the area.	Local government, Chambers of Commerce and other community organizations to actively engage young adults in community leadership positions, i.e. Leadership Conrad.	Near term	

Goal	Objective	Action (include resources and who is responsible)	Timeframe (Ongoing, Near term, Mid-term, Long-term)	Date Accomplished
		Work with local agencies to identify the needs of young families and identify potential service gaps (social services, health care, etc.).	Near term	
		Local government to work with local agencies (youth groups and schools) to promote activities and entertainment for youth.	Near term	
	Design facilities and services to accommodate people of all ages and abilities.	Local government to support ADA access to facilities and services, including seeking funding from programs that assist with accessibility (MDT TA, CDBG, Housing Rehab, CDBG Public Facilities).	Long-term	

Goal	Objective	Action (include resources and who is responsible)	Timeframe (Ongoing, Near term, Mid-term, Long-term)	Date Accomplished
Land Use				
Preserve agricultural land and promote an environment for successful agricultural operations.	Encourage development in areas that are not in agricultural production.	Local government to utilize right-to-farm protections in Montana Code. MCA 76-2-901. Agricultural activities legislative finding and purpose. (1) The legislature finds that agricultural lands and the ability and right of farmers and ranchers to produce a safe, abundant, and secure food and fiber supply have been the basis of economic growth and development of all sectors of Montana's economy. In order to sustain Montana's valuable farm economy and land bases associated with it, farmers and ranchers must be encouraged and have the right to stay in farming. (2) It is therefore the intent of the legislature to protect agricultural activities from governmental zoning and nuisance ordinances.	Ongoing	
		County Extension Agent to provide information regarding conservation easements and other incentives to preserve agricultural land. Commit to conducting additional studies and encourage activities that meet this goal.	Ongoing	

Goal	Objective	Action (include resources and who is responsible)	Timeframe (Ongoing, Near term, Mid-term, Long-term)	Date Accomplished
		Local government to coordinate land use policies and infrastructure development to preserve water resources used by agricultural, recreational, municipal, and other beneficial users.	Ongoing	
		Work with Pondera County/MSU Extension to take actions to educate and support the public in managing invasive species in croplands and pasturelands and regenerating degraded soils to prevent erosion and increase productivity.	Ongoing	
		Local government to update subdivision regulations to reflect changes in state requirements or land use patterns and develop review procedures for exempt divisions, including review of filed documents that create divisions without survey.	Near term	
Development that is compatible with existing land uses, protects small town character and minimizes negative impacts.	Establish or maintain policies and regulations that promote compatibility with existing land uses, protects small town character and that minimizes negative	Coordinate with incorporated municipalities on preferred land use patterns and future expansion areas as identified in their Growth Policies.	Mid-term	
	impacts.	Encourage new development to locate within existing communities or within areas identified for future growth.	Mid-term	

Goal	Objective	Action (include resources and who is responsible)	Timeframe (Ongoing, Near term, Mid-term, Long-term)	Date Accomplished
Housing				
Meet housing needs for all ages, incomes, and special needs groups.	Expand housing stock to meet the need for Low to Moderate Income (LMI) families and first-time homebuyers.	Utilize housing organizations such as the Great Falls Housing Authority or Neighborworks to seek resources to improve housing quality, condition, and availability and support efforts to build affordable homes and rentals, including single family homes.	Mid-term	
	Encourage development/ improvement of affordable homes and rentals to meet the needs of a growing workforce, including single family homes.	Local government/ planning board to have efficient processes in place that encourage housing development.	Mid-term	
		Local government to support housing developers with access to grant and loan funding for multi-family and single-family housing (CDBG, HOME, Housing Tax Credit).	Mid-term	
	Develop a variety of housing types to meet the needs of the changing population.	Promote and encourage the use of commercial and residential structures, including historic preservation of buildings, to develop rental units in currently unused spaces (i.e., above businesses, within unused government facilities).	Mid-term	
		Local government exercises policies to promote development of multi-family rental units in incorporated areas where infrastructure and services are readily available.	Mid-term	

Goal	Objective	Action (include resources and who is responsible)	Timeframe (Ongoing, Near term, Mid-term, Long-term)	Date Accomplished
	Affordable housing for all populations.	Support grant and loan applications for the rehabilitation of existing housing designated for LMI and senior residents.	Mid-term	
		Work with housing agencies and lenders to promote programs for home improvement and rehabilitation.	Mid-term	
		Support policies and regulations that encourage affordable housing developments.	Mid-term	
Economic Development				
Diversify and expand the current economy with industries that do not threaten the rural lifestyle and/or create a strain on public services.	Attract businesses that do not create a strain on public services and increase the number of jobs that pay a living wage.	Work with Chambers of Commerce and other programs to support entrepreneur training and programs.	Mid-term	
		Utilize SEDC for business retention efforts, which includes identifying local business needs for resources and training and that encourages local job creation.	Mid-term	
		Work with SEDC, Made in Montana, Grown in Montana and Chambers of Commerce to support local businesses and promote niche markets for local products.	Long-term	
		Work with SEDC to develop and implement a long-range economic plan that builds on the strengths of the County, such as agricultural production, natural resources, water, rail, access to Interstate 15, and energy transportation corridors.	Mid-term	

Goal	Objective	Action (include resources and who is responsible)	Timeframe (Ongoing, Near term, Mid-term, Long-term)	Date Accomplished
		Participate in local CEDS planning and work with Sweetgrass Development and Pondera Port Authority to qualify for funding opportunities.	Mid-term	
		Local government and organizations such as the MSU Extension Service to encourage value added agriculture practices that may integrate production with processing of agricultural products.	Near term	
Local Services				
Meet safety needs for all residents of Pondera County.	Provide emergency response, fire and medical care services for all residents in Pondera County.	Local government to implement and maintain the Pre- Disaster Mitigation Plan and Community Wildfire Protection Plan.	Near term	
		Promote efforts by Montana Department of Natural Resources and Conservation (DNRC) to study and mitigate flood prone areas and update flood maps.	Near term	
		Support fire departments and emergency medical response teams to maintain service and encourage volunteers.	Ongoing	
Provide competitive cell phone and internet service for all residents.	Encourage improved service by communication providers.	Support the efforts of local communication providers to install services that provide residents and businesses with competitive communication access.	Ongoing	

Goal	Objective	Action (include resources and who is responsible)	Timeframe (Ongoing, Near term, Mid-term, Long-term)	Date Accomplished
Public Facilities				
public infrastructure as needed to serve County residents of all ages, incomes, and special needs groups.	Systematically plan and budget for capital improvements within the County, City, and Towns to efficiently maintain and upgrade public infrastructure as	Local government to develop a Comprehensive Capital Improvements Plan (CCIP) to identify needed infrastructure and facility projects.		
	needed	Planning board to determine the Long-term benefit of installing new infrastructure to new development in unincorporated areas.		
		Implement local guidelines that require studies that address impacts to county infrastructure that may occur as a result of new projects, such as wind farms, transmission lines, oil and gas projects, and major water transmission facilities.	Mid-term	
		Update local subdivision regulations and other planning documents to ensure that proposed developments are adequately served by infrastructure and that developers are responsible for some or all of the infrastructure extension and improvement costs.	Near term	

Goal	Objective	Action (include resources and who is responsible)	Timeframe (Ongoing, Near term, Mid-term, Long-term)	Date Accomplished
		Local government to coordinate regularly with the Montana Department of Transportation to advocate for state assistance in maintaining and improving county roads. The County is adverse to the installation of roundabouts and discourages their installation on roads within the county.	Ongoing	
Provide residents of Pondera County with adequate drinking water resources.	Implement policies and procedures that protect drinking water quality and quantity.	Work with the State of Montana Department of Environmental Quality (DEQ) to update all County water discharge permits.	Ongoing	
Natural Resources				
Preserve the high quality of life and natural heritage of Pondera County.	Protect the high quality of life and natural heritage of Pondera County, such as wildlife, scenic vistas, clean air and cultural resources.	Local government to enforce the design, construction and permitting regulations adopted by local, state and federal agencies that protect air quality and other natural or cultural resources.	Ongoing	
		Local government to utilize maps and information that identify areas of sensitive lands and lands with high natural resource value to inform their decisions.	Ongoing	
		Local government to work with existing agencies to discourage development in areas with high natural resource value such as wildlife habitat and migration corridors, scenic areas, and archeological sites.	Ongoing	

Goal	Objective	Action (include resources and who is responsible)	Timeframe (Ongoing, Near term, Mid-term, Long-term)	Date Accomplished
Recreation				
Preserve the high quality of life and natural heritage of Pondera County.	Retain natural outdoor areas for recreational opportunities, wildlife habitat, hunting and fishing, and tourism.	Local government to work with local, state and federal agencies to maintain access to public lands and support new access opportunities.	Ongoing	
		Work with the County Weed Department to control the spread of noxious weeds and reduce areas of noxious weeds.	Ongoing	
Enhance the recreational opportunities for residents and visitors to Pondera County.	Encourage the development of new recreational opportunities and the maintenance of	Continue to expand the existing walking path network located in and around the City of Conrad.		
	existing recreational opportunities.	Support additional specialized recreational facilities, such as tennis courts, pickle ball courts, frisbee golf, etc.	Ongoing	

## 13. Works Cited

- AirNav. (2023, October). Conrad Airport FAA Information. Retrieved from AirNav: https://www.airnav.com/airport/ S01
- Borgen, G. (1995). A Town is Born (Conrad, Montana). Pondera History Association.
- Central Montana. (2023, May). *Pondera County Montana*. Retrieved from Central Montana: https:// centralmontana.com/montana\_counties/pondera\_county/#:~:text=A%20portion%20of%20the%20 Lewis%20%26%20Clark%20National,along%20with%20part%20of%20the%20Blackfeet%20Indian%20 Reservation.
- City of Conrad. (2015). City of Conrad Zoning Code.
- City of Conrad. (2022). City Code of Conrad, Montana. Retrieved from https://codelibrary.amlegal.com/codes/ conradmt/latest/conrad\_mt/0-0-0-1
- Conrad Museum. (2012, May). *Fort Conrad*. Retrieved May 2023, from Conrad Museum: https://conradmuseum. org/2012/05/01/fort-conrad/
- Conrad NRCS. (2020). *Pondera County Long Range Plan*. Retrieved from https://www.nrcs.usda.gov/sites/ default/files/2022-10/Pondera-Long-Range-Plan-2019.pdf#:~:text=Pondera%20County%20Canal%20 and%20Reservoir%20Company%20%28PCCRC%29%20The,reviewed%20by%20the%20local%20 conservation%20district%20as%20needed.
- Conrad NRCS. (2023). 2020-2025 Pondera County Long Range Plan. Retrieved from https://www.nrcs.usda. gov/sites/default/files/2022-10/Pondera-Long-Range-Plan-2019.pdf#:~:text=Pondera%20County%20 Canal%20and%20Reservoir%20Company%20%28PCCRC%29%20The,reviewed%20by%20the%20 local%20conservation%20district%20as%20needed.
- Headwaters Economics. (2023). A Profile of Wildfire Risk Pondera County, MT. Retrieved from file:///L:/0980-Pondera%20County/-01522-County\_Growth\_Policy/Documents/County%20Information/Pondera\_ Wildfire\_Risk.pdf
- Headwaters Economics. (2023). *Demographic Profile*. Headwaters Economics' Economic Profile System. Retrieved from https://headwaterseconomics.org/apps/economic-profile-system/
- Heritage, M. N. (2023, 1 13). Natural Heritage Map Viewer. Retrieved from mtnhp.org/MapViewer/.
- Keenan, J. (2017, January). *The Whoop Up Trail*. Retrieved May 2023, from HistoryNet: https://www.historynet. com/the-whoop-up-trail/
- MBMG. (2023, October). *MBMG GIS Data Hub Site*. Retrieved from Montana Bureau of Mines and Geology: https://gis-data-hub-mbmg.hub.arcgis.com/
- MBOGC. (2023, October). Board of Oil and Gas Conservation Online Data. Retrieved from Montana DNRC: https:// dnrc.mt.gov/bogc/
- Montana Board of Crime Control. (2023). Offense Rates by County. Retrieved from Montana Board of Crime Control: https://dataportal.mt.gov/t/MBCC/views/CIM-AnnualCountyOffenseRates/Dash\_ AnnualRates?iframeSizedToWindow=true&%3Aembed=y&%3AshowAppBanner=false&%3Adisplay\_ count=n&%3AshowVizHome=n&%3Aorigin=viz\_share\_link
- Montana Department of Agriculture. (2017). *Montana Noxious Weed Management Plan*. Retrieved from https://agr.mt.gov/\_docs/NWTF-docs/MT-Noxious-Weed-Management-Plan--Update-2017.pdf
- Montana Department of Commerce. (2020). County Population Projection. Retrieved from Montana Census and Economic Information Center. https://dataportal.mt.gov/t/DOC/views/CEIC\_REMI\_POPULATION\_ PROJECTION\_COUNTY\_AGE\_RACE\_SFE/Trend?%3Aorigin=card\_share\_link&%3Aembed=y

- Montana Department of Commerce. (2022). U.S. Census Bureau Population Estimates Program. Retrieved from Census and Economic Information Center. https://dataportal.mt.gov/t/DOC/views/CEIC\_PEP\_ POPULATION\_SFE/Population?%3Aorigin=card\_share\_link&%3Aembed=y
- Montana Department of Transportation. (2023). 2023-2027 Statewide Transportation Improvement Program. Retrieved from https://www.mdt.mt.gov/publications/docs/plans/stip/2023stip-final.pdf?v=1
- Montana Department of Transportation. (2023, October). *MDT County Maps*. Retrieved from Montana Department of Transportation: https://www.mdt.mt.gov/travinfo/maps/county-maps.aspx
- Montana DEQ. (2019). Final Environmental Assessment for the Proposed Class II Landfill Expansion Project. Retrieved from https://www.deq.mt.gov/files/Land/SolidWaste/Documents/docs/NMJRDD-EA-FINAL-2019.pdf?ver=2019-02-26-161520-950
- Montana DNRC. (2023). Central Montana Regional Hazard Mitigation Plan. Retrieved from file:///L:/0980-Pondera%20County/-01522-County\_Growth\_Policy/Documents/County%20Information/HMP\_Annex-M-Pondera-County-Draft-6-9-23.pdf
- Montana DNRC. (2023, October). Stream and Gage Explorer. Retrieved from Stream and Gage Explorer. https://gis.dnrc.mt.gov/apps/StAGE/#
- Montana DNRC. (2023, October). Water Adjudication (pre-1973 Water Rights). Retrieved from Montana DNRC Water Resources: https://dnrc.mt.gov/Water-Resources/Water-Rights/Adjudication
- Montana DPHHS. (2023). *Medicaid and Public Mental Helath Services for Adults*. Retrieved from Montana Department of Health and Human Services: https://dphhs.mt.gov/assets/BHDD/AdultMHGeneralDocs/ Montanamentalhealthcenters.pdf
- Montana DPHHS. (2023). Public Assistance Dashboard. Retrieved from Montana DPHHS: https://dphhs.mt.gov/ InteractiveDashboards/publicassistancedashboard
- Montana Natural Heritage Program. (2023, June). *Natural Heritage Map Viewer*. Retrieved from Montana Natural Heritage Program: https://mtnhp.org/MapViewer/?t=6
- Montana Office of Public Instruction. (2023). *Interactive Dashboards*. Retrieved from Growth and Enhancement of Montana Students: https://gems.opi.mt.gov/school-district-data
- Montana Office of Rural Health. (2022). 2022 Community Health Needs Assessment, Conrad, Montana. Retrieved from https://www.logan.org/data/content/File/LHC\_2022\_CHNA-Report-FINAL.pdf
- Montana State Library. (2023). Land Ownership in Pondera County. Pondera County, Montana.
- Montana State Library. (2023). *Legislative Snapshot*. Retrieved from Montana State Library: https://mslservices. mt.gov/Legislative\_Snapshot/Broadband/Default.aspx
- Montana State University. (2023). *Wind for Schools Program*. Retrieved from Wind and Renewables Center. https://www.montana.edu/wind/wac-wind-for-schools.html
- NOAA. (2023, October). Climate at a Glance TIme Series. Retrieved from National Centers for Environmental Information: https://www.ncei.noaa.gov/access/monitoring/climate-at-a-glance/county/time-series/ MT-073/pcp/12/8/1900-2023?trend=true&trend\_base=10&begtrendyear=1895&endtrendyear=2023
- NOAA. (2023, October). *Drought Conditions for Pondera County*. Retrieved from National Integrated Dought Information System: https://www.drought.gov/states/montana/county/Pondera
- Pondera County. (2007). Community Wildfire Protection Plan. Retrieved from http://archive-dnrc.mt.gov/ divisions/forestry/docs/fire-and-aviation/wui/pondera\_cwpp.pdf
- Pondera County. (2023). *Sheriff's Office*. Retrieved from Pondera County Montan: https://www. ponderacountymontana.org/sheriff

Pondera County. (2023). *Superintendent of Schools*. Retrieved from Pondera County Montana: https://www.ponderacountymontana.org/treasurer

Pondera County Growth Policy Committee. (2011). Pondera County Growth Policy.

- Pondera CWPP Committee. (2007). 2077 Pondera County Community Wildfire Protection Plan. Retrieved from https://dnrc.mt.gov/\_docs/forestry/cwpp/PonderaCWPP2007.pdf
- Pondera History Association. (1973). *Pondera.* Retrieved from https://mtmemory.recollectcms.com/nodes/ view/5605?keywords=&lsk=eff64b664d335b48bbd900906e98cfb2
- SDWIS. (2023, October). *Drinking Water Watch*. Retrieved from SDWIS Drinking Water Branch: https://sdwisdww. mt.gov/DWW/index.jsp
- State of Montana. (2023). Lease or Rent General Provisions, Montana Code Annotated 76.8.1. *Montana Code Annotated*.
- Sweetgrass Development. (2022). Comprehensive Economic Development Strategy (CEDS). Retrieved from https://www.sweetgrassdevelopment.org/\_files/ugd/63b205\_f88f1f742bba4adab94f8a08ea78719f.pdf
- U.S. Bureau of Labor and Statistics. (2023). *Data Finder*. Retrieved from https://beta.bls.gov/dataQuery/ find?st=200&r=100&s=popularity%3AD&q=Montana&fq=survey:[la]&more=0
- U.S. Census Bureau. (2023). Industries in Pondera County, Montana. Retrieved from Statistical Atlas: https:// statisticalatlas.com/county/Montana/Pondera-County/Industries
- U.S. Census Bureau. (2023). *QuickFacts, Pondera County, Montana*. Retrieved from U.S. Census Bureau: https://www.census.gov/quickfacts/fact/table/ponderacountymontana,tetoncountymontana,US/PST045222
- U.S. Census Bureau. (2023, August). *Selected Housing Characteristics*. Retrieved from United States Census Bureau: https://data.census.gov/table?g=050XX00US30073&tid=ACSDP5Y2010.DP04
- U.S. Department of Agriculture. (2017). *Montana County Summary Highlights.* Retrieved from https://www.nass. usda.gov/Publications/AgCensus/2017/Full\_Report/Volume\_1,\_Chapter\_2\_County\_Level/Montana/
- U.S. Department of Agriculture. (2024, June). *Census of Agriculture*. Retrieved from National Agricultural Statistics Service: https://www.nass.usda.gov/Publications/AgCensus/2022/Online\_Resources/County\_Profiles/Montana/cp30073.pdf
- University of Montana. (2023). *Nonresident Visitor Expenditures by Location*. Retrieved from Institute for Tourism & Recreation Research: https://www.umt.edu/tourism-recreation-research/interactive-data/default.php
- USDA NRCS. (2023, October). *Programs & Initiatives Pondera County*. Retrieved from USDA NRCS Environmental Quality Incentives Program: https://www.nrcs.usda.gov/programs-initiatives/eqip-environmentalquality-incentives/montana/whats-available-in-my-county/pondera-county#:~:text=Climate%20 factors%20affecting%20agriculture%20vary%20widely%3A%20mean%20annual,the%20growing%20 season%20is%206
- USDA NRCS. (2023, October). *Sun-Teton-Marias Daily Conditions*. Retrieved from NRCS National Water and Climate Center. https://www.nrcs.usda.gov/wps/portal/wcc/home/quicklinks/states/montana/daily/ basinDaily/stm
- USFWS. (2023, October). *Featured Species*. Retrieved from Montana Ecological Services Field Office: https:// www.fws.gov/office/montana-ecological-services/species
- Valier Book Company. (1981). *Harvest of Memories.* Valier, Montana: Griggs Printing and Publishing. Retrieved from https://mtmemory.recollectcms.com/nodes/view/90425
- WSP. (2023). Draft Regional Hazard Mitigation Plan, Annex M Pondera County.



Appendix A: Growth Policy Fact Sheet

> Pondera County, Montana Growth Policy 2024

**Understand the Growth Policy** 

Know the key issues involved

Have your say in the outcome

# Pondera County / City of Conrad Growth Policy Update

Envisioning the County's future and working to achieve it rather than just reacting to change and dealing with it from one short-range, quick-fix solution to another as events occur.

## **Project Overview**

Pondera County Commissioners and the City of Conrad Council, in an effort to address the most critical issues facing the County now and in the near future, have authorized the County Planning Board to develop a Growth Policy (or Comprehensive Plan).

### What is a Growth Policy?

A Growth Policy is a community's growth and development plan. It evaluates existing community conditions and sets goals for housing,

land use, economic development, local services, public safety, natural resources, transportation, and other unique characteristics and features of the community.

A Growth Policy isn't a regulation or ordinance, but it serves as the legal basis for enacting them.

## Why a Growth Policy in a County with little or no growth?

*Change will happen.* Whether that means growth or decline in population and resources, both require a plan to address a variety of issues within the County. The 1999 Montana Legislature changed the terms "master plan" and "comprehensive plan" to "growth policy". The terms are now synonymous under Montana statute. 76-1-601 through 76-1-606, Montana Code Annotated (MCA) establishes minimum requirements for Growth Policies, although local governments still have the option of deciding whether to prepare and adopt Policies for their jurisdictions.

### How do I get involved?

Contact Robie Culver or Kathy Thompson, Growth Policy Consultants at 406.442.8594 or rculver@seaeng.com and kthompson@seaeng.com or members of the local Planning Committee: Tiffany Christensen (tiffany@conradlibrary.com), Becky Kujava (pondera@montana.edu), Mary Klette (MaryKlette@yahoo.com), Carol Green (cmgwrites@msn.com); Brooke Wheeler (brooke.anderson1217@icloud.com)

View information on the Project Website at www.ponderaconrad.stahlyprojects.com.

Attend upcoming Public Meetings: watch for announcements in the newspaper or on the County's web site.







### What are the advantages to having a Growth Policy?

- *Maintains community values* preserves cultural and historical values, helps maintain the character of the community
- Makes safer communities sets standards and promotes projects that improve infrastructure and services (roads, bridges, water resources, sewer systems, solid waste, fire and emergency services, health facilities)
- Promotes affordable housing
- Saves money Identifies growth patterns that minimize the cost to provide local services and infrastructure
- Builds community greater understanding of issues
- Attracts business a more attractive and well planned community
- Provides funding opportunities elevates community management in the eyes of funding agencies

#### What are key issues the Growth Policy will focus on?

Statute requires certain elements to be addressed in the Growth Policy and the Planning Board has identified some key issues but the *residents and stakeholders in Pondera County & the City of Conrad have an opportunity to identify additional issues.* 

#### LAND USE

Analysis of how land is used (residential, commercial, industrial, agriculture, public, transportation) and direction on future use or constraints for future development.

#### **POPULATION**

Projections to help local government estimate type and quantity of public facilities and services required in the future. Analysis of population characteristics to help the community prepare for events such as decrease in school enrollments or an increase in the elderly population.

#### HOUSING

Determine type, size, location, quantity, and quality of housing in the community. How will housing options affect land use, transportation facilities, employment, health, recreation, and public facilities. Produce an implementation plan for meeting local housing needs.

#### **ECONOMIC CONDITIONS**

Analyze income and employment information to reflect the County/City's current economic situation. Analysis will help influence decisions about land area for new businesses, transportation networks, infrastructure (water & sewer), and residential development.

### LOCAL SERVICES

Fire protection, law enforcement, water and sewer service, public health, education, library, social services, parks and recreation, utilities, other governmental or non-governmental services considered of value to the community. How are we doing? What can be better?

#### **PUBLIC FACILITIES**

Roads, streets, bridges, buildings, public infrastructure, and other County/City facilities. What Capital needs are important?

#### NATURAL RESOURCES

Physical and environmental characteristics and constraints evaluation. How will these affect land use, economic development, and health and safety issues related to construction. Includes inventory of sand and gravel resources and their compatibility with existing and future development.

#### **RECREATIONAL ACCESS**

Examine recreational opportunities' role in the County/City. Determine how growth of the industry might affect land use, natural resources, and public facilities.





Appendix B: Public Outreach

> Pondera County, Montana Growth Policy 2024

## Pondera County & City of Conrad Growth Policy Public Involvement Plan

Activity	Survey	Public Meeting/Open House	Website	Press and Other
Tasks to Accomplish	<ul> <li>Utilize results of Sweetgrass Economic Development CEDS Survey</li> <li>Determine need for additional survey of local issues/needs related to growth. Revisit this after reviewing the CEDS Survey</li> </ul>	<ul> <li>April 2023 — general educational/open house public meeting</li> <li>Planning Board decide when, where, and format; consider multi-community venues</li> <li>Stahly develop press release and legal ad</li> <li>Allow for general comments on growth issues (or lack thereof) in Pondera County and City of Conrad</li> <li>August 2023 — public comment on final draft</li> <li>Planning Board decide when, where, and format</li> <li>Stahly develop press release and legal ad</li> </ul>	<ul> <li>Create site to post information about the development of the policy, provide awareness of how to get involved, provide plan updates, allow for comment—ensure that comments include name and address of respondent.</li> <li>Post link to project web site on social media and community websites</li> <li>Include information about subdivision regulations on the same site</li> </ul>	<ul> <li>Growth Policy Fact Sheet—contacts to include emails of all PB members</li> <li>Community outreach—Planning Board members attend City/Town council meetings to provide update</li> <li>Independent Observer—press release regarding Growth Policy in conjunction with each public meeting</li> <li>Personal outreach to local civic or other organizations including state and federal agencies</li> <li>Post bulletins in public spaces in all communities</li> <li>Get various announcements regarding Growth Policy on Commission/Council Agendas as an announcement</li> </ul>
Anticipated Start- Completion		Public Announcements: to newspaper to run two consecutive weeks before each public event Planning Office post to web site (County, City, facebook, etc.)	Provide regular posts and monitoring until 05/23	Legal notice of Public Meetings publish twice two weeks before public meeting dates Press releases: in conjunction with legal notice Personal outreach: throughout

## Pondera County/City of Conrad **Growth Policy Survey**

Thank you for your interest in the Pondera County/City of Conrad Growth Policy. Pondera County and the City of Conrad have assigned a Planning Committee to update local Growth Policies which will encompass the unincorporated Towns of Dupuyer and Brady. The Town of Valier has completed a separate Growth Policy. The Committee will utilize the results of this survey to help set priorities as they prepare these updates. Please complete the survey below and email to: Robie Culver, Growth Policy Technician: rculver@seaeng.com

or mail to: Stahly Engineering & Associates 3530 Centennial Drive Helena, MT 59601

Please return no later than June 15, 2023. Do not submit more than one survey.

This survey is also available online at: www.ponderaconrad.stahlyprojects.com

Please provide the zip code of your permanent residence:

## General

- 1. Why do you choose to live in Pondera County and/or the City of Conrad (check all that apply)?
  - □ Lifestyle/Quality of Life
  - □ Recreational opportunities
  - □ Low population/Community

- □ Business/employment opportunities
- $\Box$  My job/remote work
- □ Public safety/safe environment low crime/community safety
- $\Box$  Other (which ones):

## Land Use

1. What activities affect land use in a way that may affect your livelihood or way of life (use a +/- to indicate positive/negative impacts).

Agricultural

- Recreational (access to public lands for recreation)
- Open Space

Urban Development

- Sand and Gravel Resources
- 2. Rural Pondera County currently does not have zoning. Should Pondera County consider county-wide zoning?
  - □ Yes
- 3. The City of Conrad currently has zoning regulations. If you live in Conrad, please answer this question. Score the following 1-4 (4 = most important and 1 = least important) based on why zoning is important to you:
  - Protect property value
  - Protect community character
  - Protect open space and recreational areas
  - Other

Protect quality of environment

Natural Resource (oil, gas, mining) Development \_\_\_Heavy Industrial (processing, manufacturing)

- Control development type
- Maintain rural atmosphere
- Zoning is not important to me

4.	Are there areas of the County/City of Conrad where residential development should be promoted
	(check all that apply)?

□ Within currently populated areas

 $\Box$  In rural areas

- $\Box$  Other please provide comment:
- 5. Are there areas of the County/City of Conrad where commercial development should be promoted (check all that apply)?

 $\Box$  Within currently populated areas

- $\Box$  In rural areas
- $\Box$  Other please provide comment:
- 6. Are there areas of the County/City you feel are unsuitable for growth? Where?
- 7. If a large-scale industry (windfarm, solar farm, hog farm, feed lot, etc) were planning to develop in Pondera County or from a visible location near a well-used travel way, do you think the county should regulate the location or building of such a development to mitigate potential detrimental aesthetic value?

□ Yes Comments: □ No

## Population

- 1. Would you like to see population growth occur in the County/City of Conrad?
  - □ Yes Comments:
  - 🗆 No

Population has decreased slightly in Pondera County over the last 10 years. The age categories with the largest increase are those over 65 and those between the ages of 18 and 34. Projections suggest that the population of the county will continue to be heavily weighted toward those older than 65.

- 2. Based on current population demographics, is there a need for additional aging services (i.e. health care, nursing home, assisted living) in the County or in your community?
  - □ Yes Comments:
  - 🗆 No
- 3. Based on projected populations demographics, is there a need for additional services related to youth and child-bearing age adults (i.e. maternal health care, child care, school expansion) in the County or in your community?

□ Yes Comments:

🗆 No

## Housing

- 1. Does your community need additional affordable and/or starter housing for lower income families or senior citizens in the area?
  - □ Yes Comments:
  - 🗆 No

- 2. Does your community need additional housing?
  - □ Yes Comments:
  - 🗆 No
- 3. Is there a need for assisted living facilities for elderly or disabled individuals in the County/City of Conrad?
  - □ Yes Comments:
  - 🗆 No
- 4. Are there adequate long-term rental units available in your community?
  - □ Yes Comments:
  - 🗆 No

## **Economic Conditions**

- 1. Would you like to see economic growth occur in the County/City of Conrad?
  - □ Yes Comments:
  - 🗆 No
- 2. What economic development activities should be considered to promote new and existing industry/business? Check all activities you feel would be appropriate.
  - □ Issuing industrial development revenue bonds to help industries acquire land and construct buildings, without a County-wide tax increase for local citizens.
  - □ Business development and management assistance (i.e. through agencies including Sweetgrass Development Corporation).
  - Developing a community marketing strategy aimed at attracting telecommuters (individuals working for outside industries who live and work away from their home office) to Pondera County.
  - $\Box$  Lower taxes for new industry.
  - □ Offset training costs for new employees (i.e. through means other than County funds such as business development grants through the Montana Department of Commerce).
  - $\Box$  Tourism promotion programs.
  - □ Main Street environmental cleanup/reclamation.
  - $\Box$  Other please provide comment:
- 3. Are more employment opportunities needed in the County?
  - 🗆 Yes
  - $\Box$  No
- 4. If yes, please specify the top 3 types of employment opportunities most desirable, placing a 1 on what single item you feel is the highest priority, a 2 for the next highest and a 3 for the third highest.
  - \_\_\_\_Agricultural related labor
  - \_\_\_\_Agricultural Product Processing (Meat,
  - Feed)
  - \_\_\_\_Heavy Industry
  - Light Manufacturing
  - \_\_\_\_\_Teleworking Opportunities
  - \_\_\_\_Construction
  - \_\_\_\_Retail Trade

- \_\_\_\_Medical
- \_\_\_\_Service Industry (Professional)
- \_\_\_\_Service Industry (Non-professional)
- \_\_\_\_Tourism
- \_\_\_\_Other please provide comment:
- \_\_\_\_Small business

**Local Services** 

- 1. Please rank the services the County provides that you feel are most important (1 most important; 13 least important).
  - \_\_\_\_Structure Fire protection
  - \_\_\_\_Wildland fire protection
  - \_\_\_Law enforcement
  - \_\_\_\_Disaster emergency services
  - \_\_\_\_Emergency preparedness
  - \_\_\_\_Public health
  - \_\_\_\_Library

- \_\_\_\_Social services
- \_\_\_\_Education
- \_\_\_\_Noxious weed management
- Search and Rescue
- \_\_\_\_EMS
- \_\_\_\_Water/Sewer Districts
- \_\_\_\_Solid Waste
- \_\_\_\_Others (please specify) \_\_\_\_\_
- 2. Do you feel the County is adequately providing local services?

🗆 Yes	Comments:
	Comments

- 🗆 No
- 3. Are there services that the County does not provide that you feel are important to residents of the County and should be provided? (i.e. rural high speed internet, county owned water and sewer, etc.) Comment:
- 4. Please rank the services Conrad provides that you feel are most important (1 most important; 6 least important).

Fire protection	Stormwater
Water service	Solid waste
Sewer	Parking/Vehicle Charging Stations
	Others (please specify)

- 5. If you reside within Conrad do you feel the City is adequately providing local services? □ Yes Comments:

  - 🗆 No
- Are there services that the City of Conrad does not provide that you feel are important to residents of the City and should be provided? (i.e. recreational facilities, water or sewer services, etc.)
   Comment:

## **Public Facilities**

- 1. Please rank the County managed facilities you feel are most important (1 most important; 12 least important).
  - \_\_\_Roads/Streets
  - \_\_Bridges
  - \_\_\_Courthouse/Law Enforcement Center
  - \_\_\_Senior/Community Center
  - \_\_\_Fire Hall/EMS

- \_\_\_Airport
- \_\_County Shops
- \_\_\_Library
- \_\_Cemetery
- \_\_Other (which ones):

- 2. Do you feel the County adequately provides and maintains public facilities?
  - 🗆 Yes

🗆 No

□ Mostly, with some problem areas (see below)

□ Not as adequately as I believe they should be (see below)

Comment:

- 3. Are there facilities that the County does not own or manage that you feel would benefit the residents of the County? (i.e. clinic, park, recreation facilities, museum, cemetery, etc.)
- 4. If you reside within Conrad do you feel the City adequately provides and maintains public facilities? □ Yes
  - 🗆 No
  - $\Box$  Mostly, with some problem areas (see below)
  - $\Box$  Not as adequately as I believe they should be (see below)
  - Comment:
- 5. Please rank the City managed facilities you feel are most important (1 most important; 5 least important).

Roads/Streets	Library
City Shop	Parks/Trails
City Office	Other (which ones):

6. Are there facilities that the City/Town does not own or manage that you feel would benefit the residents of the County? (i.e. clinic, park, recreation facilities, museum, etc.)

## **Natural Resources**

1. What do you consider to be the most important issues related to the County/City of Conrad natural resources (check all that apply)?

\_\_\_Protection of water bodies

\_\_\_Fish and wildlife management

\_\_Wildland-Urban Interface (defensible space and water supply)

\_\_\_Natural resource development (i.e. mining, energy, wildlife habitat, block management, sand/gravel) Comment:

- 2. Should the County promote the development of natural resources to boost the local economy?
  - $\Box$  Yes

🗌 No

Comment:

<b>Recreational</b>	Access
---------------------	--------

- 1. Are the recreational opportunities in Pondera County adequate?
  - 🗆 Yes
  - 🗆 No
- 2. What additional facilities should be pursued by the County to promote recreational access? (improved roads, etc. to established hunting/fishing accesses, camping, etc.)
- Is recreation in Pondera County that is promoted by other government agencies (i.e. Forest Service, BLM, FWP, Blackfeet Reservation, etc.) causing impacts that should be addressed by the County?
   Yes

\_ Yes Comment:

- 🗆 No
- 4. If you reside in Conrad are the recreational opportunities in the City adequate?
  - 🗆 Yes
  - 🗆 No
- What additional facilities should be pursued by the City to promote recreational access? (trails, swimming pool, etc.) Comment:

Additional Issues You Believe the County Should Consider in the Growth Policy

If you wish to receive further notifications about the development of the Growth Policy, please provide the following information:

Name

Address

Phone Number

Email Address

## **Community Survey Results for Pondera County/Conrad**

Note: 15 responses were received between 04/05/23 and 09/18/23, all from zip code 59425

#### General

Why do you choose to live in Pondera County and/or the City of Conrad (check all that apply)?

Lifestyle/Quality of Life – 9 Recreational opportunities – 1 Low population/Community – 4 School – 4 Business/employment opportunities – 4 My job/remote work – 10 Public safety/safe environment – low crime/community safety – 8 Other (which ones): Family is here; Always been home; Property size and value; Affordability

#### Land Use

Rural Pondera County currently does not have zoning. Should Pondera County consider county-wide zoning?

Yes - 3

No - 12

Are there areas of the County/City of Conrad where residential development should be promoted (check all that apply)? Within currently populated areas – 12

In rural areas – 8

Other: Improve current residential properties; Build densely in Conrad. Apartments are great; Town perimeter; The large trailer court on East side of Bandow to 21, Theilman NW, Ellis W.

Are there areas of the County/City of Conrad where commercial development should be promoted (check all that apply)? Within currently populated areas – 13

In rural areas – 8

Other: Current industrial park. Complete infrastructure promised. Roadways and stormwater; Conrad East Industrial Park especially

Are there areas of the County/City you feel are unsuitable for growth?

Where? Farmland; Water supply dependent. Capitalize on existing infrastructure

If a large-scale industry (windfarm, solar farm, hog farm, feed lot, etc.) were planning to develop in Pondera County or from a visible location near a well-used travel way, do you think the county should regulate the location or building of such a development to mitigate potential detrimental aesthetic value?

Yes - 9

No - 5

Comments: A wind farm or solar farm would be much less of an issue than something involving animals; Especially hog farms and feed lots

#### Population

Would you like to see population growth occur in the County/City of Conrad?

Yes - 14 No - 0 Comments: Maybe

Based on current population demographics, is there a need for additional aging services (i.e. health care, nursing home, assisted living) in the County or in your community?

Yes - 3 No - 3 Comments: Based on projected populations demographics, is there a need for additional services related to youth and child-bearing age adults (i.e. maternal health care, childcare, school expansion) in the County or in your community?

Yes - 14 No - 1

Comments: Childcare and school buildings updated; Neighborhood plans

#### Housing

Does your community need additional affordable and/or starter housing for lower income families or senior citizens in the area?

Yes - 14 No - 1 Comments: Need updated, quality homes

Does your community need additional housing?

Yes - 15

No - 0

Comments: Improved conditions of current housing

Is there a need for assisted living facilities for elderly or disabled individuals in the County/City of Conrad?

Yes - 7 No - 8 Comments:

Are there adequate long-term rental units available in your community?

Yes - 1

No - 14

Comments: Again, quality needs improved. Couple landlords with multiple units don't upkeep like rest of neighborhood

#### **Economic Conditions**

Would you like to see economic growth occur in the County/City of Conrad?

Yes - 15

No - 0

Comments: More businesses

What economic development activities should be considered to promote new and existing industry/business? Check all activities you feel would be appropriate.

Issuing industrial development revenue bonds to help industries acquire land and construct buildings, without a County-wide tax increase for local citizens. - 9

Business development and management assistance (i.e. through agencies including Sweetgrass Development Corporation). - 12

Developing a community marketing strategy aimed at attracting telecommuters (individuals working for outside industries who live and work away from their home office) to Pondera County. - 8

Lower taxes for new industry. - 5

Offset training costs for new employees (i.e. through means other than County funds such as business development grants through the Montana Department of Commerce). - 9

Tourism promotion programs. - 6

Main Street environmental cleanup/reclamation. - 15

Other – please provide comment: Allow bigger name businesses to be in Conrad

Are more employment opportunities needed in the County?

Yes - 15

No - 0

Comments: Cannabis farming industry; Mechanic/trucking/auto detailing/auto repair/tire shops/more retailers/thrift shops/art/museums/places to eat that serve a variety of food/etc.

#### Local Services

Do you feel the County is adequately providing local services?

Yes - 9

No - 5

Comments: Non-emergency medical needed on weekends

Are there services that the County does not provide that you feel are important to residents of the County and should be provided? (i.e. rural high-speed internet, county owned water and sewer, etc.)

Comments: Rural high-speed internet; Emergency notification, i.e. fire this fall; Road improvements, better maintenance, water to rural residents; Internet is a good one. County should maintain trees on city streets to prevent accidents and injury;

If you reside within Conrad do you feel the City is adequately providing local services?

Yes - 8

No - 2

Comments: Many good services, municipal pool could use an upgrade; More for Senior Citizens; They do ok but more could be done

Are there services that the City of Conrad does not provide that you feel are important to residents of the City and should be provided? (i.e. recreational facilities, water or sewer services, etc.)

Yes

No

Comments: Emergency planning and communication; A good recreational center. And a bigger choice for events; Youth recreational facilities like pool hall, arcade, rather than sending kids to a bar; Recreational facilities; An indoor public facility, activity facility to keep citizens from going crazy in winter; Attract new businesses; Tree trimming, recreational facilities, family activities, places for children to go do things, regular green water pickup, recycling bins in every ally, art things, city murals, statues; Recreational and social services

#### **Public Facilities**

Do you feel the County adequately provides and maintains public facilities?

Yes - 2

No - 1

Mostly, with some problem areas - 5

Not as adequately as I believe they should be - 1

Comments: Cemetery is not being maintained well; Terrific rest stop, parks could use a little love; Roads need gravel & better maintenance; The streets need to be swept better!! They are disgusting!; Roads need to be swept better; Need to maintain roads better

Are there facilities that the County does not own or manage that you feel would benefit the residents of the County? (i.e. clinic, park, recreation facilities, museum, cemetery, etc.)

Comments: Any recreational facilities would be welcome; Recreation facilities; We need a prison!; There's not a lot of recreation areas. I am not really aware of any clinic unless that's the public health. There could be more that's done. Giant potholes and things happen a ton; Recreation, park, museum, social services

If you reside within Conrad do you feel the City adequately provides and maintains public facilities?

Yes - 2

No - 1

Mostly, with some problem areas - 8

Not as adequately as I believe they should be - 2

Comments: Streets are cleaned and plowed but why aren't there more stop signs and repairs to sidewalks?; We need more recreation available. We need somewhere indoors to exercise during cold weather; Some streets are rough. East industrial park needs a street; Improvements - prioritize Main St., city sidewalk maintenance, need rules & regulations on clearing and improving outward appearance of property-business & personal; Street cleaning and maintenance!; They need to maintain roads better

Are there facilities that the City/Town does not own or manage that you feel would benefit the residents of the County? (i.e. clinic, park, recreation facilities, museum, etc.)

Comments: Roads, Recreation facilities; We should utilize Pondera Creek on South - make a little park for families; There's a ton that our county could benefit from; A ton of things we could do to make Conrad a better place; City doesn't need to own or manage more of anything they need to do a better job of maintaining what they have especially the roads; Recreation, museum, trails, dog park, social services

#### **Natural Resources**

What do you consider to be the most important issues related to the County/City of Conrad natural resources (check all that apply)?

Protection of water bodies - 8

Fish and wildlife management - 6

Wildland-Urban Interface (defensible space and water supply) - 3

Natural resource development (i.e. mining, energy, wildlife habitat, block management, sand/gravel) - 8 Comments: Farm land soil depletion undermining economy

Should the County promote the development of natural resources to boost the local economy?

Yes - 12

No - 1

Comments: If you mean what is farmed and produced by farmers, not if you mean mining or exploitation of wild resources; In sustainable, non-extractive ways; Oil, gas, gravel

#### **Recreational Access**

Are the recreational opportunities in Pondera County adequate?

Yes - 3

No - 9

What additional facilities should be pursued by the County to promote recreational access? (improved roads, etc. to established hunting/fishing accesses, camping, etc.)

Comments: Camping, parks; Not much choice. A recreational fitness center would be nice. More walking pathway; Indoor activities for youth, especially during cold weather; A lake near Conrad; Camping, A golf course; We lost access to most of my favorite natural spots because land owners blocked access and no one does anything about it; Improved roads; Trails, public wildlife, and outdoor spaces

Is recreation in Pondera County that is promoted by other government agencies (i.e. Forest Service, BLM, FWP, Blackfeet Reservation, etc.) causing impacts that should be addressed by the County?

Yes - 0

No - 12

If you reside in Conrad are the recreational opportunities in the City adequate?

Yes - 4

No - 8

What additional facilities should be pursued by the City to promote recreational access? (trails, swimming pool, etc.) Comments: Updated swimming pool. Splash park is in progress - will be nice when it is done. Teen activities are extremely limited; Added walking pathways. Outdoor musical instruments on pathway. Splashpark; Indoor activities for youth especially during cold weather; Walking path, improve/maintain pool. Skate park. Ice rink in town/less exposed; A complete walking trail that loops around and through Conrad, indoor rec facility; The pool could be managed better to attract more patrons, young & old; Golf course; Dance/yoga studio and gym; Let's get a dog park, water park, skate park, skating rink, more trails, an obstacle course. Let's make corn mazes and have festivals, museums, and fairs; Trails, dog park, recreational facilities

#### Additional issues you believe the County should consider in the Growth Policy:

- Failing schools ability to support incoming students with potential growth
- Investment in the cannabis industry
- Decent restaurants, better grocery access and quality. Community garden/growing areas
- County Road improvements need to be addressed
- Conrad has always been content on staying small, but there's just not enough new people and young people to maintain the elderly anymore. And the lack of things for children to do is a deterrent
- The city needs to encourage and support more outside businesses why not have bigger name restaurants or stores if we can get them here it will encourage local businesses to provide more and be better to compete



Appendix C: Existing Planning Documents

> Pondera County, Montana Growth Policy 2024

## CENTRAL MONTANA

# Regional Hazard Mitigation Plan Annex M Pondera County

2023-2028

FEMA REVIEW DRAFT

**Blackfeet Nation** Blaine County Cascade County Chippewa Cree Tribe -Rocky Boys Reservation Chouteau County Fergus County **Glacier County** Hill County Judith Basin County Liberty County Petroleum County Phillips County Pondera County **Teton County Toole County** 



vsp

## M.1 Mitigation Planning and County Planning Team

This County Annex builds on previous versions of the Pondera County Hazard Mitigation Plan last updated in 2018. As part of the regional planning process, the County established a County Planning Team (CPT) to develop the mitigation plan and identify potential mitigation projects. The following incorporated communities participated in the DMA planning process with the County:

• City of Conrad

The Town of Valier was invited to participate in the 2023 Regional HMP, but was unable to fully participate due to limited staff availability. Information on the Town's capabilities, vulnerabilities, and activities have been retained in the plan document for reference and in case the Town is able to join the regional planning process in the future.

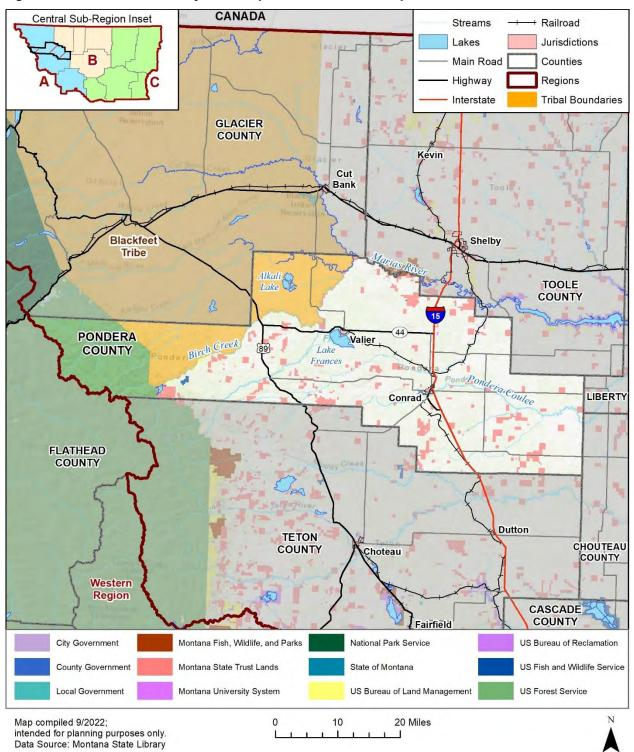
More details on the planning process followed and how the counties, municipalities and stakeholders participated can be referenced in Chapter 3 of the base plan. A full list of local government departments and stakeholders that participated can be found in Appendix A.

## **M.2 Community Profile**

## M.2.1 Geography and Climate

Pondera County is located in the north-central Montana, with Conrad serving as the County seat. It covers an area of approximately 1,640 square miles and has a population of around 6,000 people. The county is bounded by Glacier County to the north, Toole County to the northeast, Liberty County to the east, Teton County to the south, and Flathead County to the west. Pondera County is a relatively flat region that is dominated by the Great Plains. The eastern part of the county is characterized by rolling hills and prairies, while the western part is more mountainous, with the Rocky Mountains rising to the west of the county. The county is home to several rivers, including the Marias River, which flows through the eastern part of the county, and the Teton River, which flows through the western part. The Two Medicine River also flows through the southern part of the county. Figure M-1 displays a map of the County.

According to the National Weather Service, Pondera County has a semi-arid continental climate, which is characterized by cold winters and warm summers. The County receives relatively low precipitation, with an average annual precipitation of around 12-15 inches. In the winter, temperatures can be quite cold, with average temperatures ranging from 15°F to 35°F. Snowfall is common during the winter months, with an average snowfall of around 40-50 inches per year. In the summer, temperatures are generally warm, with average temperatures ranging from 70°F to 85°F.





## M.2.2 Population Trends

According to the 2020 U.S. Census, Pondera County is the 33rd most populous county in Montana with a total population of 4,971. The U.S. Census Bureau reported the County experienced a -7.1% change in population since the 2010 census. The population of Pondera County has had periods oscillating between population growth and decline over the past 40 years. Table M-1 below shows the population trends for Pondera County, the City of Conrad, and the Towns of Valier and Heart Butte over the last 40 years, where data was available. See Section M.2.3 for information on the demographics and description of populations in the County its participating jurisdiction, the City of Conrad, compared to the rest of the State of Montana.

Incorporated Community	1980	1990	1980- 1990 Change	2000	1990- 2000 Change	2010	2000- 2010 Change	2020	2010- 2020 Change
City of Conrad	3,074	2,902	-6%	2,766	-4.7%	2,570	-7.1%	2,318	-9.8%
Town of Valier	-	519	-	526	1.3%	509	-3.2	530	4.1%
Town of Heart Butte	-	-	-	698	-	582	-16.6	609	4.6%
Pondera County	5,572	5,050	-9.4%	5,267	4.2%	5,324	1.6%	4,971	-7.1%

Table M-1	Population Trends in Pondera County 1980-2020
-----------	---

Source: US Census 1980-2020, https://data.census.gov/

## M.2.3 Demographics

The 2016-2020 American Community Survey (ACS) reports demographic estimates for Pondera County, summarized in Table M-2 below.

Table M-2	Demographic Estimates for Pondera Co	ounty (2016-202	20 ACS)
	Characteristic	City of	Pondera

Characteristic	City of Conrad	Pondera County	State of Montana
Percentage of persons below 150% poverty estimate	22.4%	24.9%	24.1%
Unemployment Rate estimate	4.8%	8.7%	4.0%
Percentage of housing cost-burdened occupied housing units with annual income less than \$75,000 (30%+ of income spent on housing costs) estimate	-	17.7%	21.4%
Percentage of persons with no high school diploma (age 25+) estimate	6.8%	6.8%	7.5%
Percentage uninsured in the total civilian noninstitutionalized population estimate	6.5%	7.7%	9.6%
Percentage of persons aged 65 and older estimate	21.9%	20.6%	22.1%
Percentage of persons aged 17 and younger estimate	24.3%	24.1%	21.3%
Percentage of civilian noninstitutionalized population with a disability estimate	19.4%	17.7%	15.6%

Characteristic	City of Conrad	Pondera County	State of Montana
Percentage of single-parent households with children under 18 estimate	3.5%	1.4%	3.9%
Percentage of persons (age 5+) who speak English "less than well" estimate	1.7%	1.3%	0.3%
Minority (other than white non-Hispanic) estimate	8.4%	18.8%	14.6%
Percentage of housing in structures with 10 or more units estimate	8.7%	1.4%	3.3%
Percentage of mobile homes estimate	9.1%	7.3%	13.1%
Percentage of occupied housing units with more people than rooms estimate	-	1.2%	2.1%
Percentage of households with no vehicle available estimate	4.2%	2.5%	4.9%
Percentage of persons in group quarters estimate	-	3.3%	2.8%
Percentage Female estimate	52.8%	50.5%	49.7%
Median Age estimate	40.0	41.1	40.1
Median Gross Rent estimate	\$845	\$746	\$836
Median House Value estimate	\$134,900	\$149,700	\$244,900
Percent Unoccupied Housing Units estimate	18.6%	20.5%	15.3%

Source: ACS 2016-2021, https://data.census.gov/

## **M.2.4 Social Vulnerability**

Social vulnerability is broadly defined as the susceptibility of social groups to the adverse impacts of natural hazards, including disproportionate death, injury, loss, or disruption of livelihood. Social vulnerability considers the social, economic, demographic, and housing characteristics of a community that influences its ability to prepare for, respond to, cope with, recover from, and adapt to environmental hazards. Additional details on social vulnerability and the National Risk Index (NRI) can be found in Section 4.1.1.5 of the Base Plan.

The NRI ranked the social vulnerability in Pondera County as Relatively High, with a score of 71.9. This is higher than 18% of counties within Montana. Refer to HIRA for more information on social vulnerability. Demographic factors that can influence the social vulnerability rating are displayed in Table M-2. The ACS reports that a significant portion of the population in Pondera County (around a quarter of the population) is below the 150% poverty level. Nearly 25% of the population is aged 17 and younger, indicating that many individuals are still dependent on a caretaker; similarly, approximately 20% of the county is aged 65 or older, indicating the possibility for issues living independently and increased vulnerability to some specific hazards. The estimated population living with a disability is 17.7%, which is greater than the state. While the NRI does not provide data at a city level, it is possible to view data on a census tract level at the online FEMA NRI website.

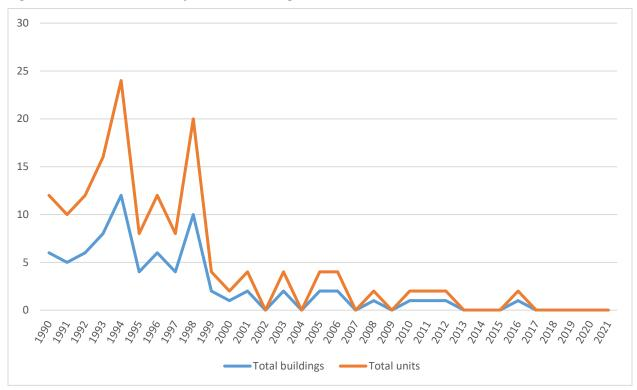
## **M.2.5 Development Trends**

Pondera County is not experiencing significant population growth or residential construction; however, the County Planning Team (CPT) has noted that there is continuous building in the City of Conrad. The previous 2018 HMP also noted little growth or population increases in the planning area.

City of Conrad: The CPT noted that Industrial and commercial building has been stagnant, although building is ongoing. The City adopted and currently operates under the 2021 IRC building codes.

The U.S. Census Bureau Building Permit Survey provides information and local statistics on new privatelyowned residential construction. Figure M-2 below displays the new privately owned housing unit authorizations by year in Pondera County. Since the last plan update, there has been no new residential development in the county with zero building permits issued since 2018.

Figure M-2 New Privately Owned Housing Unit Authorizations



Source: US Census Bureau, https://www.census.gov/construction/bps/data\_visualizations/index.html

## M.2.6 Economy

٠

Table M-3 below provides a brief overview of economic characteristics in Pondera County. The following information is provided by the U.S. Census Bureau American Community Survey (ACS) 5-year estimates from 2016-2020.

Table M-3 Por	ndera County	<b>Economic Profile</b>
---------------	--------------	-------------------------

Economic Characteristics	Pondera County
Families Below Poverty Level	10.0%
Individuals Below Poverty Level	17.6%
Median Home Value	\$149,700
Median Household Income	\$54,235
Per Capita Income	\$27,114

Economic Characteristics	Pondera County
Population > 16 Years Old in Labor Force	62.0%
Population Employed	57.8%

Source: U.S. Census Bureau ACS 5-year estimates, 2016-2020

Table M-4 below shows the breakdown of employment in Pondera County by the industry sector. According to the ACS, the leading employment sectors in the County are educational services, and health care and social assistance, which composes over a quarter of the total employment in the County, followed by agriculture, forestry, fishing and hunting, and mining.

#### Table M-4 Pondera County Occupation by Industry Profile

Industry	Population Employed	Percent of Labor Force
Agriculture, forestry, fishing and hunting, and mining	499	19.5%
Construction	110	4.3%
Manufacturing	29	1.1%
Wholesale trade	165	6.4%
Retail trade	304	11.9%
Transportation and warehousing, and utilities	160	6.2%
Information	23	0.9%
Finance and insurance, and real estate and rental and leasing	64	2.5%
Professional, scientific, and management, and administrative and waste management services	111	4.3%
Educational services, and health care and social assistance	680	26.5%
Arts, entertainment, and recreation, and accommodation and food services	147	5.7%
Other services, except public administration	85	3.3%
Public administration	187	7.3%

Source: U.S. Census Bureau ACS 5-year estimates, 2016-2020

## **M.3 Hazard Identification and Risk Assessment**

## **M.3.1 Identified Hazards**

The County Planning Team (CPT) reviewed significant hazards for inclusion in the hazard mitigation plan. The 2018 Pondera County plan identified the following hazards:

- Dam Failure
- Droughts
- Flooding
- Severe Summer Weather

- Severe Winter Weather
- Tornadoes
- Wildfire

Several changes were made from the 2018 Pondera County Hazard Mitigation Plan to be consistent with the 2023 Montana Central Region Hazard Mitigation Plan. Dam failure, drought, flooding, severe summer

weather, and severe winter weather are still profiled. Tornadoes has been amended to include windstorms, and wildland fire has been changed to wildfire. In addition, numerous new hazard profiles have been added, including communicable disease, cyber-attack, earthquake, hazardous materials incidents, landslide, human conflict, transportation accidents, and volcanic ash.

Pondera County's Overall Hazard Significance\* Summary Table provides a summary of the overall hazard significance for the hazards evaluated in this plan, showing variability by jurisdiction in Table M-5 below. More details on hazards can be found in Chapter 4 of the base plan.

Hazard	Pondera County	City of Conrad
Communicable Disease	Medium	Medium
Cyber-Attack	High	High
Dam Failure	Medium	Medium
Drought	Medium	Medium
Earthquake	Medium	Medium
Flooding	Medium	Medium
Hazardous Materials Incident	High	High
Landslide	Low	Low
Severe Summer Weather	High	High
Severe Winter Weather	High	High
Human Conflict	Low	Low
Tornadoes & Windstorms	High	High
Transportation Accidents	High	High
Volcanic Ash	Low	Low
Wildfire	High	High

 Table M-5
 Pondera County Overall Hazard Significance by Hazard and Jurisdiction\*

\*Significance based on a combination of Geographic Extent, Potential Magnitude/Severity and Probability as defined below.

Geographic Extent	Probability of Future Occurrences
<u>Negligible</u> : Less than 10 percent of planning area or isolated single-point occurrences	<u>Unlikely</u> : Less than 1 percent probability of occurrence in the next year or has a recurrence interval of greater than every
Limited: 10 to 25 percent of the planning area or limited single- point occurrences	100 years. <u>Occasional</u> : Between a 1 and 10 percent probability of
<u>Significant</u> : 25 to 75 percent of planning area or frequent single-point occurrences	occurrence in the next year or has a recurrence interval of 11 to 100 years.
Extensive: 75 to 100 percent of planning area or consistent single-point occurrences	Likely: Between 10 and 90 percent probability of occurrence in the next year, or has a recurrence interval of 1 to 10 years
Potential Magnitude/Severity	<u>Highly Likely</u> : Between 90 and 100 percent probability of occurrence in the next year or has a recurrence interval of less
Negligible: Less than 10 percent of property is severely	than 1 year.
damaged, facilities and services are unavailable for less than 24	Overall Significance

hours, injuries and illnesses are treatable with first aid or within the response capability of the jurisdiction. <u>Limited</u> : 10 to 25 percent of property is severely damaged, facilities and services are unavailable between 1 and 7 days, injuries and illnesses require sophisticated medical support that does not strain the response capability of the jurisdiction, or results in very few permanent disabilities. <u>Critical</u> : 25 to 50 percent of property is severely damaged, facilities and services are unavailable or severely hindered for 1 to 2 weeks, injuries and illnesses overwhelm medical support for a brief period of time or result in many permanent disabilities and a few deaths. overwhelmed for an extended period of time or many deaths occur. <u>Catastrophic</u> : More than 50 percent of property is severely damaged, facilities and services are unavailable or hindered for more than 2 weeks, the medical response system is overwhelmed for an extended period of time, or many deaths occur.	Low: Two or more of the criteria fall in the lower classifications or the event has a minimal impact on the planning area. This rating is also sometimes used for hazards with a minimal or unknown record of occurrences/impacts or for hazards with minimal mitigation potential. <u>Medium</u> : The criteria fall mostly in the middle ranges of classifications and the event's impacts on the planning area are noticeable but not devastating. This rating is also sometimes utilized for hazards with a high impact rating but an extremely low occurrence rating. <u>High</u> : The criteria consistently fall along the high ranges of the classification and the event exerts significant and frequent impacts on the planning area. This rating is also sometimes utilized for hazards with a high psychological impact or for hazards that the jurisdiction identifies as particularly relevant.
--	---

## **M.3.2 Building Inventory and Assets**

People, property, critical facilities/infrastructure, and other important assets in Pondera County are exposed to the hazards identified in this plan. Table M-6 summarizes the property inventory for the County and each participating jurisdiction, based on improvement value (i.e., structures) and includes the building count and value grouped by parcel type and jurisdiction. This is an assessment of the overall property exposed within the County and by jurisdiction.

Assets inventoried to determine vulnerability include people, structures, critical facilities, and natural, historic, or cultural resources. For the regional planning process, locally available GIS databases were utilized. Parcel and assessor data was obtained through Montana's MSDI Cadastral website. This Statewide database provided the basis for building exposure and property types. The focus of the analysis was on improved or developed parcels, identified based on an improvement value greater than zero. Property types were used to identify occupancy types as shown in the following table, which includes summations of total improved value for the various property types.

Jurisdiction	Improved Parcels	Improved Value	Content Value	Total Value
City of Conrad	1,120	\$164,632,369	\$97,344,735	\$261,977,104
City of Valier	351	\$34,470,201	\$18,168,953	\$52,639,154
Pondera County	1,198	\$233,715,635	\$211,212,488	\$444,928,123
Total	2,704	\$437,500,385	\$330,942,235	\$768,442,620

#### Table M-6 Pondera County Building Inventory and Value by Jurisdiction

Source: MSDI Cadastral database, <u>https://msl.mt.gov/geoinfo/msdi/cadastral/</u>, accessed 4/14/2022

Total building exposure within Pondera County based on an analysis of improved parcels is approximately \$768 million, with over \$437 million in improved value properties and \$330 million of contents at-risk. Of the \$768 million of total building exposure in Pondera County, approximately 35% is located in the City of Conrad and over half is located in the unincorporated County. Residential properties represent the greatest portion of structures in the County, accounting for \$355 million in total value (46.2%).

	-	-	•		
Jurisdiction	Property Type	Improved Parcels	Improved Value	Content Value	Total Value
City of Conrad	Commercial	2	\$27,830	\$27,830	\$55,660
	Exempt	29	\$26,022,800	\$26,022,800	\$52,045,600
	Industrial	5	\$1,999,420	\$2,999,130	\$4,998,550
	Residential	1,081	\$136,574,689	\$68,287,345	\$204,862,034
	Vacant	3	\$7,630	\$7,630	\$15,260
	Total	1,120	\$164,632,369	\$97,344,735	\$261,977,104
City of Valier	Agricultural	1	\$11,950	\$11,950	\$23,900
	Commercial	1	\$152,870	\$152,870	\$305,740
	Exempt	9	\$1,701,225	\$1,701,225	\$3,402,450
	Residential	339	\$32,602,496	\$16,301,248	\$48,903,744
	Vacant	1	\$1,660	\$1,660	\$3,320
	Total	351	\$34,470,201	\$18,168,953	\$52,639,154
Pondera	Agricultural	511	\$91,652,798	\$91,652,798	\$183,305,596
County	Commercial	2	\$48,590	\$48,590	\$97,180
	Exempt	25	\$53,498,702	\$53,498,702	\$106,997,404
	Industrial	5	\$21,710,030	\$32,565,045	\$54,275,075
	Residential	644	\$66,716,325	\$33,358,163	\$100,074,488
	Vacant	11	\$89,190	\$89,190	\$178,380
	Total	1,198	\$233,715,635	\$211,212,488	\$444,928,123
	Grand Total	2,704	\$437,500,385	\$330,942,235	\$768,442,620

Table M-7	Pondera County	y Total Exposure b	y Jurisdiction and Property Type
-----------	----------------	--------------------	----------------------------------

Source: MSDI Cadastral database, https://msl.mt.gov/geoinfo/msdi/cadastral/, accessed 4/14/2022

### **Critical Facilities, Infrastructure, and Other Important Community Assets**

A critical facility is defined as one that is essential in providing utility or direction either during the response to an emergency or during the recovery operation. Much of this data is based on GIS databases associated with the 2022 Homeland Infrastructure Foundation-Level Data (HIFLD). Other critical facility databases were also used, such as the National Bridge Inventory (NBI), with supplementation from the HMPC. Where applicable, this information was used in an overlay analysis for hazards such as dam incidents, flood, and wildfire.



Source: FEMA

FEMA organizes critical facilities into seven lifeline categories as shown in Figure M-3. These lifeline categories standardize the classification of critical facilities and infrastructure that provide indispensable service, operation, or function to a community. A lifeline is defined as providing indispensable service that enables the continuous operation of critical business and government functions, and is critical to human health and safety, or economic security. These categorizations are particularly useful as they:

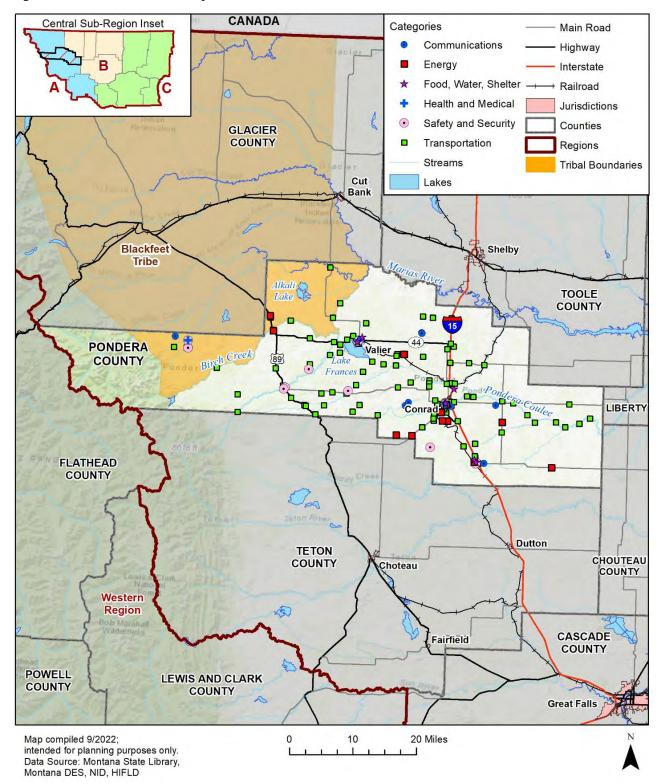
- Enable effort consolidations between government and other organizations (e.g., infrastructure owners and operators).
- Enable integration of preparedness efforts among plans; easier identification of unmet critical facility needs.
- Refine sources and products to enhance awareness, capability gaps, and progress towards stabilization.
- Enhance communication amongst critical entities, while enabling complex interdependencies between government assets.
- Highlight lifeline related priority areas regarding general operations as well as response efforts.

Table M-8 below summarizes the number of critical facilities by jurisdiction. Figure M-4 through Figure M-5 displays the location of critical facilities by FEMA Lifeline in Pondera County and its jurisdictions.

Jurisdiction	Communications	Energy	Food, Water, Shelter	Hazardous Material	Health and Medical	Safety and Security	Transportation	Total
City of Conrad	-	1	2	-	1	10	-	14
City of Valier	-	-	2	-	1	5	1	9
Pondera County	14	15	4	-	1	11	97	142
Grand Total	14	16	8	0	3	26	98	165

Table M-8Pondera County Critical Facilities by Jurisdiction

Source: HIFLD 2022, MT DES, National Bridge Inventory





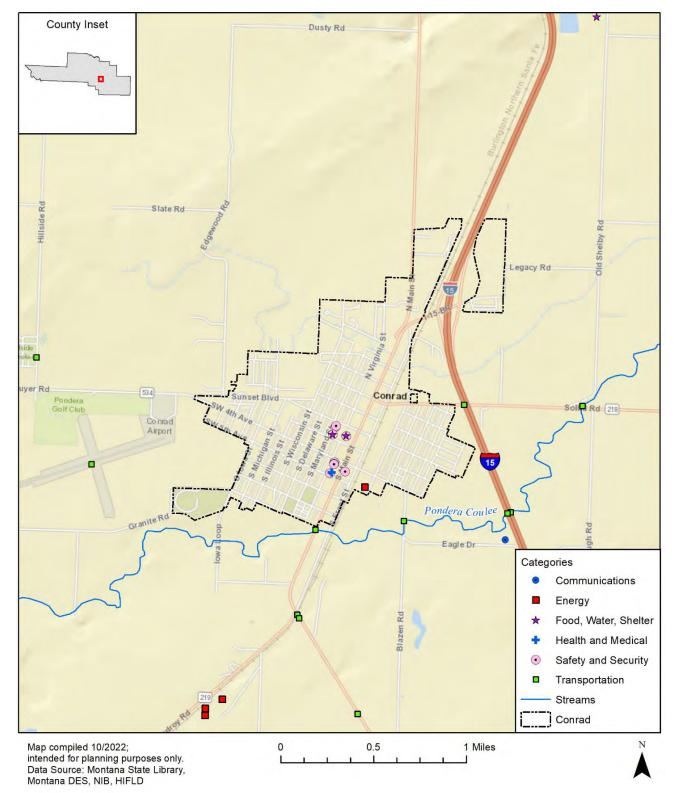


Figure M-5 City of Conrad Critical Facilities

### Natural, Historic, and Cultural Assets

Assessing the vulnerability of Pondera County to hazards also involves inventorying the natural, historical, and cultural assets of the area. This step is important for the following reasons:

- The community may decide that these types of resources warrant more protection due to their unique and irreplaceable nature and contribution to the overall economy.
- If these resources are impacted by a hazard, knowing so ahead of time allows for more prudent care in the immediate aftermath, when the potential for additional impacts are higher.
- The rules for reconstruction, restoration, rehabilitation, and/or replacement are often different for these types of designated resources.
- Natural resources can have beneficial functions that reduce the impacts of natural hazards, such as wetlands and riparian habitat, which help absorb and attenuate floodwaters.

### **Historic and Cultural Assets**

By definition, a historic property includes many types of structures, such as buildings, bridges and dams, roads, byways, historic landscapes, and many other features. The National Register of Historic Places, managed by the National Park Service and U.S. Department of Interior, is the nation's official list of cultural resources worthy of preservation. Table M-9 below lists the properties that are identified as having cultural and historic significance in Pondera County as recorded by the National Register of Historic Places.

Table M-9	Historic Properties and Districts on National Registers

Property Name	City/Town	Location	Date Listed
Two Medicine Fight Site	Browning	About 25 mi. SE of Browning	10/6/1970
Conrad City Hall (Library)	Conrad	15 4th Ave., SW	2/1/1980
Froggie's Stopping Place on the Whoop-Up Trail	Conrad	Address Restricted	4/15/1993
Valier Public School	Valier	820 3rd St.	3/28/1985

Source: National Register of Historic Places, https://irma.nps.gov/DataStore/Reference/Profile/2210280

### **Natural Resources**

Natural resources are important to include in benefit-cost analyses for future projects and may be used to leverage additional funding for projects that also contribute to community goals for protecting sensitive natural resources. Awareness of natural assets can lead to opportunities for meeting multiple objectives. For instance, protecting wetlands preserves sensitive habitats as well as attenuates and stores floodwaters.

In this regard, the Four Watersheds- Two Medicine, Milk River, Birch Creek, and Marias River- are considered as important natural resources in the county. The quality of surface water in these watersheds is directly impacted by run-off events, which usually occur during the spring snow melt and high precipitation events between April and June. During drought years in August through the fall, water quality in prairie potholes can become a concern for livestock consumption.

### **Endangered Species**

A table of endangered and threatened species in the State of Montana, as identified by the U.S. Fish and Wildlife Service, Montana Ecological Services Field Office, can be found in the Assets Summary Section in Chapter 4 of the base plan.

### M.4 Vulnerability to Specific Hazards

This section details vulnerability to specific hazards, where quantifiable, only where it differs from that of the Region as a whole. The results of detailed GIS analyses used to estimate potential for future losses are

presented here, in addition to maps of hazard areas and details by jurisdiction and building type. For a discussion of the methodology used to develop the loss estimates, refer to Chapter 4 of the base plan. In many cases Chapter 4 contains information that differentiates the risk by county thus the information is not duplicated here. For most of the weather-related hazards, the risk does not vary significantly from the Region as a whole and thus the reader should refer to Chapter 4. Only unique issues or vulnerabilities are discussed, where applicable.

- Communicable Disease
- Cyber-Attack
- Dam Failure
- Drought
- Earthquake
- Flooding
- Hazardous Materials Incident
- Landslide

- Severe Summer Weather
- Severe Winter Weather
- Human Conflict
- Tornadoes & Windstorms
- Transportation Accidents
- Volcanic Ash
- Wildfire

### M.4.1 Communicable Disease

All populations are vulnerable to communicable disease. Elder populations, young children, and individuals with pre-existing medical conditions are more likely to face long lasting impacts from communicable disease. While areas of high population density, such as the City of Conrad, are likely to experience a greater number of cases due to a larger population, these larger cities also have greater access to medical resources. Communicable disease is ranked as medium for all counties in the Central Region and there were no noted differences in ranking of communicable disease by jurisdiction in Pondera County.

Refer to Chapter 4 for a discussion of the communicable disease risk relative to Pondera County and the Central Region.

### M.4.2 Cyber-Attack

All servers, networks, and users are vulnerable to cyber-attacks in Central Montana. Pondera County is ranked as high, due to the CPTs concern for future losses due to this hazard. There are no significant variations in vulnerability to cyber-attack across Pondera County due to no recorded cyber-attack events. However, the growing rates of cyber-attacks in the United States over the past decade indicates that any area in the United States could experience greater frequency of attacks in the future.

Refer to Chapter 4 for a discussion of the cyber-attack risk relative to Pondera County and the Central Region.

### M.4.3 Dam Failure

Dam failure in Pondera County is ranked as Medium. There are four high hazard dams and seven significant hazard dams located in Pondera County. The table below identifies the dams and the nearest downstream communities which could potentially be impacted in a dam failure or incident. Refer to Chapter 4 for a discussion of the dam failure risk relative to Pondera County and the Central Region.

		a county				
					Distance To	
				Nearest	Nearest	Emerger
Hazard				Downstream	Downstream	Actio
Class	Dam Name	Owner	River	City	City (Miles)	Plans (E
High	Lake Frances East	Pondera Canal	Offstream-	Ledger	24	Yes
пуп	Dam	& Res. Co.	Hein Coulee	Ledger	24	Tes

### Table M-10 Dams in Pondera County

Hazard Class	Dam Name	Owner	River	Nearest Downstream City	Distance To Nearest Downstream City (Miles)	Emergency Action Plans (EAP)
High	Lake Frances North Dam	Pondera Canal & Res. Co.	Offstream- Birch Creek	Cut Bank	30	Yes
High	Swift Dike (Pondera)	Pondera Canal & Res. Co.	Birch Creek Offstream	None	0	Yes
High	Swift (Pondera)	Pondera Canal & Res. Co.	Birch Creek	None	0	Yes
Significant	Fowler Dam #2 (Pondera)	Orcutt Ranch Co	Fowler Coulee	Loma	82	N/A
Significant	Johnson, Howard (Pondera)	Howard S Johnson	Tr-Dead Indian Coulee	Loma	81	N/A
Significant	Fowl Mouth	Thomas McCracken	Tr-Fowler Coulee	Loma	53	N/A
Significant	Aldebaran	Michael Moore	Tr Little Flat Coulee	Ledger	7	N/A
Significant	Curry Dam	Curry Cattle Inc.	Cartwright Coulee		0	N/A
Significant	Cracker	Thomas McCracken	Tr-Dry Fork Marias River	Ledger	3	N/A
Significant	Walstom	Lavon F Walston	Tr-Pondera Coulee	Conrad	4	N/A

Source: National Inventory of Dams (NID)

With four high and seven significant hazard dams in the planning area, dam failure flooding could result in significant property losses and loss to human life. A dam incident at any of these locations could result in severe inundation to areas of Pondera County and downstream communities. Figure M-6 displays the location of dams in Pondera County and the extent of mapped inundation where data was available. There are no federally owned dams within Pondera County.

Table M-11 summarizes the estimated number of improved parcels, building values, and people within inundation zones (limited to high hazard dams that are not federally owned) in Pondera County by property type. Total property value and population at risk in Pondera County is relatively limited compared to many other counties in the Central Region. However, total property value at risk is still estimated at upwards of \$8 million. Agricultural property types represent the greatest total number of improved parcels and most property value, with approximately \$5.8 million in total property value at risk. Table M-12 summarizes the critical facilities located in Pondera County which are at risk to dam inundation. The Transportation Lifeline has the greatest number of exposed facilities, the majority of which are likely bridges.

Jurisdiction	Property Type	Improved Parcels	Improved Value	Content Value	Total Value	Population
Dia alufa at	Agricultural	8	\$495,340	\$495,340	\$990,680	
Blackfeet Tribe	Residential	2	\$308,100	\$154,050	\$462,150	6
	Total	10	\$803,440	\$649,390	\$1,452,830	6

#### Table M-11 Pondera County Parcels at Risk to Overall Dam Inundation by Jurisdiction

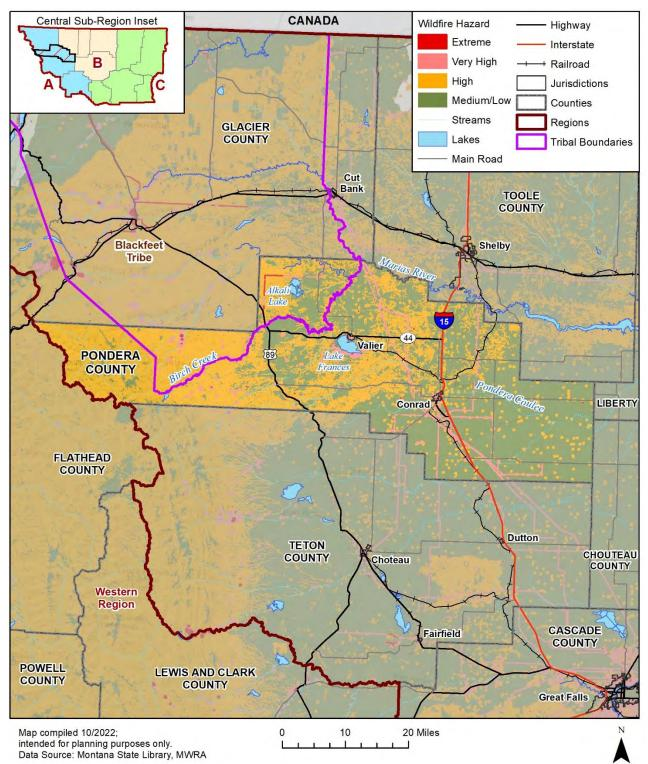
Jurisdiction	Property Type	Improved Parcels	Improved Value	Content Value	Total Value	Population
	Agricultural	15	\$2,415,130	\$2,415,130	\$4,830,260	
Pondera	Residential	15	\$1,335,162	\$667,581	\$2,002,743	41
County	Vacant	1	\$31,430	\$31,430	\$62,860	
	Total	31	\$3,781,722	\$3,114,141	\$6,895,863	41
	Grand total	41	\$4,585,162	\$3,763,531	\$8,348,693	47

Source: County Assessor data, NID, MT DNRC, WSP GIS Analysis

### Table M-12 Pondera County Critical Facilities at Risk to Dam Inundation by FEMA Lifeline

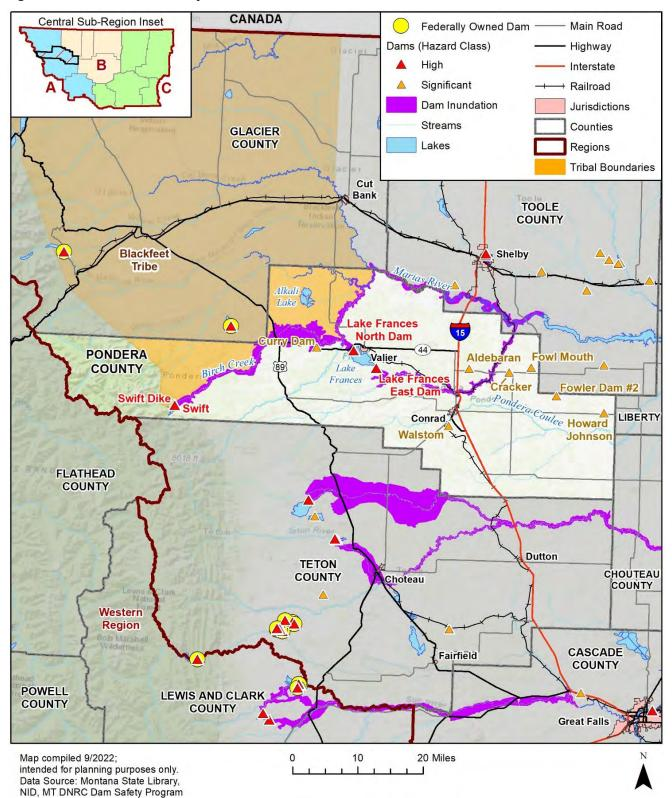
Jurisdiction	Communications	Energy	Food, Water, Shelter	Hazardous Materials	Health and Medical	Safety and Security	Transportation	Total
Pondera								
County	-	1	-	-	-	-	19	20
Total	0	1	0	0	0	0	19	20

Source: Montana DNRC Dam Safety Program, Montana State Library, NID, HIFLD 2022, Montana DES, NBI





2023-2028





2023-2028

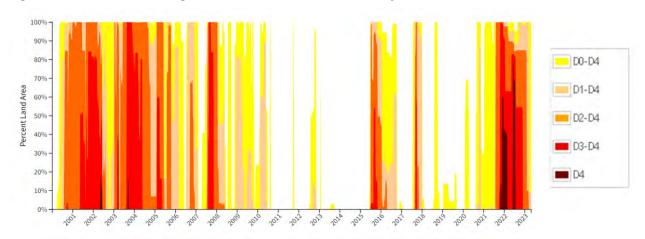
Page M-18

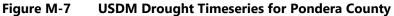
### M.4.4 Drought

Drought was rated as a hazard of medium concern in Pondera County. Between 2012 and 2021, Pondera County experienced 14 USDA emergency drought declarations, which is slightly more than the average number of drought declarations for the Central Region. The Drought Impact Reporter (2000-2021) reported that Pondera County had 32 drought impacts which affected agriculture and relief, response, and restrictions in the area.

The U.S. Drought Monitor (USDM) is a national data set released weekly, showing the severity of drought in locations across the nation. A time series showing the severity of drought in Pondera County between 2000 and 2023 (since the USDM came into being) is shown below. The chart indicates that Pondera County experienced severe drought conditions (D4) in the years 2002 and late 2021 into 2022. Due to the regional nature of drought, there is no difference between risk rating between jurisdictions.

Refer to Chapter 4 for a discussion of the drought risk relative to Pondera County and the Central Region.





Source: USDM; www.drought.gov

### M.4.5 Earthquake

There are several known fault systems throughout the State of Montana, mostly concentrated in the Western Region. However, large magnitude earthquakes that occur in the Western Region are likely to have impacts on counties in the Central Region. The potential severity of shaking and impacts to casualties and damage is not uniform across the Central Region and is likely to impact counties along the Western portion of the Region, including Pondera County. Earthquake hazards in Pondera County are therefore ranked as medium overall significance.

According to a Hazus probabilistic loss analysis conducted for a scenario with 2% in 50 years recurrence, Pondera County has the fourth greatest direct economic losses expected in the Central Region, with an estimated \$21.6 million in total direct losses. Older and historic buildings will be more vulnerable to earthquake shaking.

Refer to Chapter 4 for a discussion of the earthquake risk relative to Pondera County and the Central Region.

### M.4.6 Flooding

Table M-13 below summarizes the building counts and improved value of parcels in the County, broken out by jurisdiction, that fall within the 1% chance floodplains. Additionally, the table also summarizes loss estimate values, which are calculated based upon the improved value and estimated contents value and

assumes a two-foot deep flood which usually results in 25% of the total value, based on FEMA depthdamage curves. Pondera County has no mapped digital FEMA floodplain data currently. Therefore, Hazus floodplain data was used as a substitute to perform the analysis.

Table M-13 below indicates the greatest flood losses in each applicable jurisdiction. Residential structures are the largest property type at risk to flooding. This coincides with residential structures have the highest improved value with a total of \$5.6 million and an estimated loss of over \$2.1 million due to the 1% annual chance of flooding.

					-		
Jurisdiction	Property Type	Improved Parcels	Improved Value	Content Value	Total Value	Estimated Loss	Population
Blackfeet	Agricultural	4	\$441,280	\$441,280	\$882,560	\$220,640	
Tribe	Total	4	\$441,280	\$441,280	\$882,560	\$220,640	0
Conrad	Residential	10	\$780,806	\$390,403	\$1,171,209	\$292,802	28
	Total	10	\$780,806	\$390,403	\$1,171,209	\$292,802	28
Pondera	Agricultural	23	\$4,305,010	\$4,305,010	\$8,610,020	\$2,152,505	
County	Residential	38	\$4,915,773	\$2,457,887	\$7,373,660	\$1,843,415	105
	Total	61	\$9,220,783	\$6,762,897	\$15,983,680	\$3,995,920	105
	Grand Total	75	\$10,442,869	\$7,594,580	\$18,037,449	\$4,509,362	132

Table M-13	Pondera County Parcels at Risk to 1% Flood Hazard by Jurisdiction
------------	---

Sources: Hazus

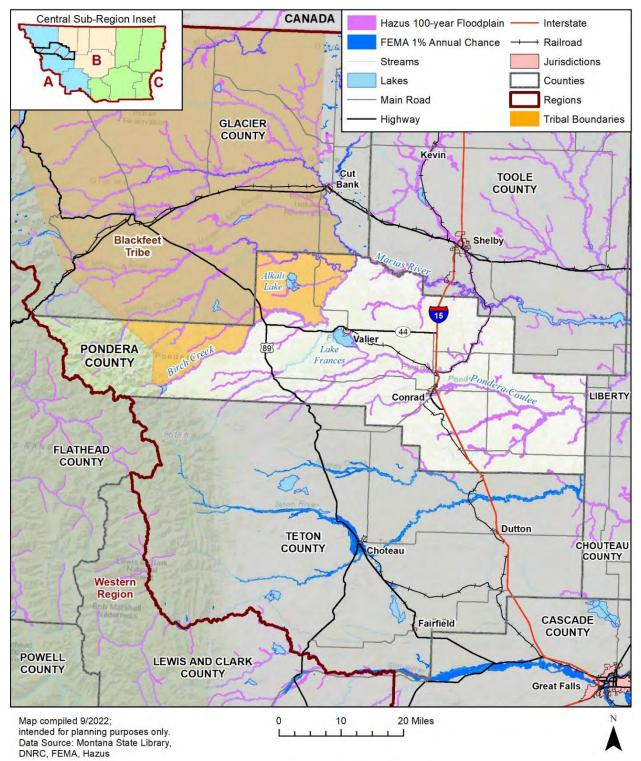
Pondera County has a total of 52 critical facilities located in the 1% annual chance floodplain. 51 are transportation lifelines and one safety and security lifeline. This is shown in Table M-14 below.

# Table M-14Pondera County Critical Facilities at Risk to 1% Annual Chance Flood Hazards by<br/>FEMA Lifeline

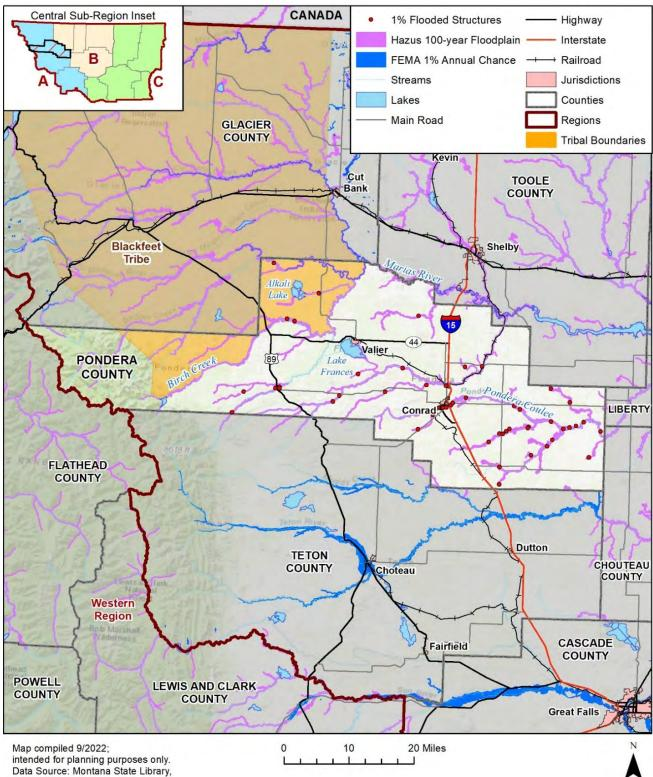
County	Jurisdiction	Communications	Energy	Food, Water, Shelter	Hazardous Materials	Health and Medical	Safety and Security	Transportation	Total
Dondora	Pondera County	-	-	-	-	-	1	51	52
Pondera	Total	0	0	0	0	0	1	51	52

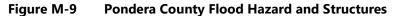
Source: Montana DNRC, FEMA, HAZUS, HIFLD 2022, MT DES, NBI

Pondera County structures that are located in the floodplain, are shown in Figure M-8 though Figure M-11 below.









DNRC, FEMA, Hazus

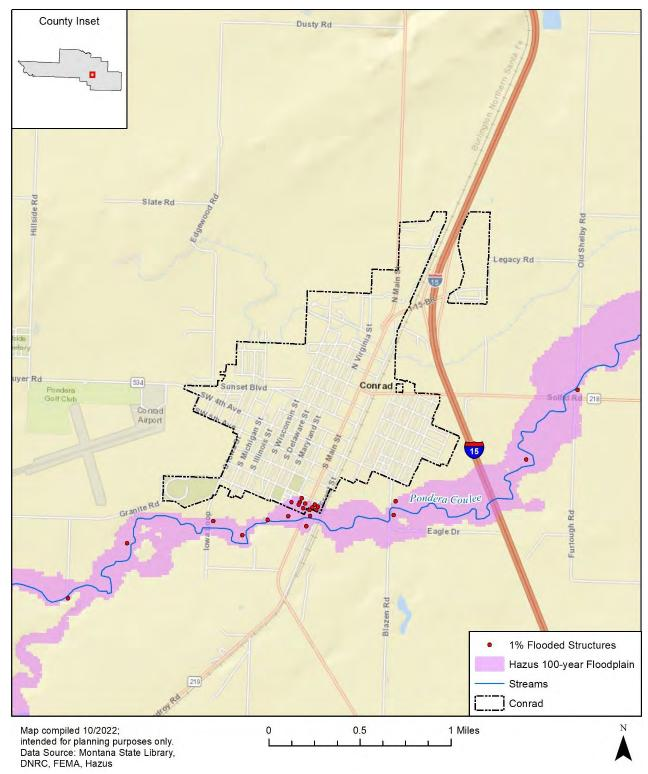


Figure M-10 Town of Conrad Flood Hazard and Structures

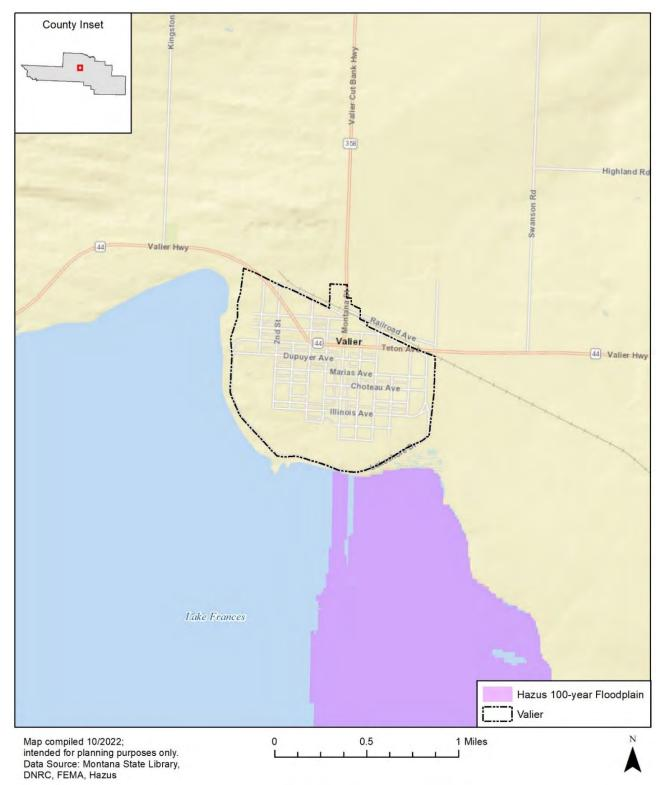
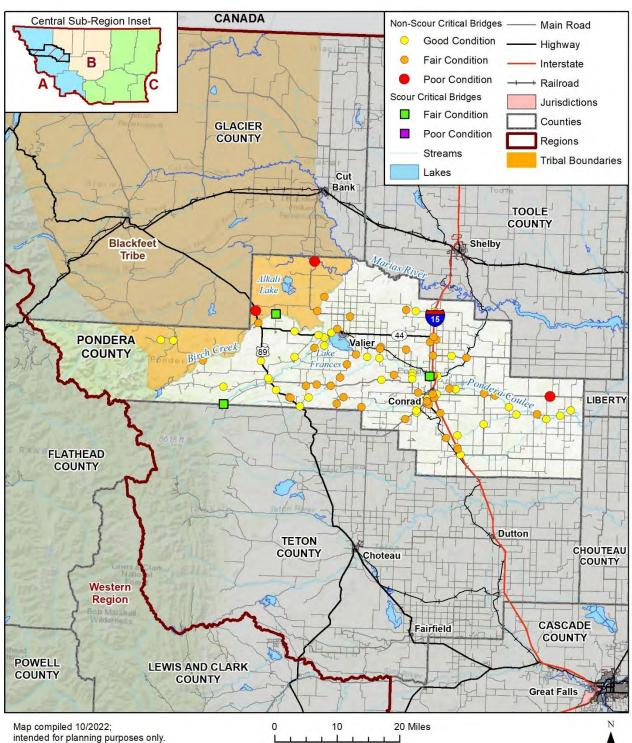


Figure M-11 Town of Valier Flood Hazard and Structures

Figure M-12 below displays the location of bridges in Pondera County and their condition. Refer to Chapter 4 for a discussion of the flood risk relative to Pondera County and the Central Region.





Data Source: Montana State Library, National Bridge Inventory

### M.4.7 Hazardous Materials Incident

Pondera County has had 24 hazardous material incidents reported to the National Response Center since 1990. Gas transmission lines pass through the Towns of Conrad and Valier. Hazardous Liquid Pipelines also pass through the Towns of Brady and Conrad. The CPT noted that hazardous materials incidents should be ranked as high due to the potential for losses, especially at train/interstate intersections in the County.

Refer to Chapter 4 for a discussion of the hazardous materials incident risk relative to Pondera County and the Central Region overall.

### M.4.8 Landslide

Landslides are ranked as a low overall significance hazard in Pondera County. There has been one recorded instance of federally declared disasters due landslides in the County, therefore, annualized losses were found to be relatively low. There were no documented differences in landslide vulnerability between jurisdictions.

Refer to Chapter 4 for a discussion of the landslide risk relative to Pondera County and the Central Region.

### **M.4.9 Severe Summer Weather**

Pondera County ranked severe summer weather as a high overall significance hazard. Pondera County experienced an average number of summer weather events relative to other counties in the Central Region, but the HMPC noted that due significant crop losses from severe summer weather, the hazard should be ranked as high. Property losses and crop losses from severe summer weather in Pondera County each totaled \$500,000, all of which occurred due to hail on June 6<sup>th</sup>, 1994. Additionally, there was one injury recorded in the County due to hail on July 10, 1989. Further details on these events were not provided by the NCEI database. All property and people are equally vulnerable to severe summer weather events in the County, and due to the regional nature of severe summer weather events, all jurisdictions in the county are rated as high.

Refer to Chapter 4 for a discussion of the severe summer weather risk relative to Pondera County and the Central Region.

### M.4.10 Severe Winter Weather

Pondera County ranked severe winter weather as a high overall significance hazard. The NCEI records severe winter weather by zones rather than by county. The Eastern Pondera and Northern Rocky Mountain Front Zones are in Pondera County. The Eastern Pondera Zone experienced 43 recorded severe winter weather events, and the Northern Rocky Mountain Front Zone experienced 257 recorded events. Severe winter weather conditions in the Rocky Mountain Front Zone had recorded losses of downed powerlines, loss of livestock, and closed roads. The CPT noted that due to potential for future losses, the ranking of this hazard for the County and City of Conrad should be noted has high.

Refer to Chapter 4 for a discussion of the severe winter weather risk relative to Pondera County and the Central Region.

### M.4.11 Human Conflict

Human conflict is ranked as an overall low significance for Pondera County, along with nearly all other counties in the Central Region. None of the 23 recorded human conflict events recorded in the Central Region occurred in Pondera County, and all jurisdictions in the county are equally vulnerable to experiencing a human conflict event in the future.

Refer to Chapter 4 for a discussion of the human conflict risk relative to Pondera County and the Central Region.

### M.4.12 Tornadoes & Windstorms

Pondera County ranked tornadoes and windstorms as a high overall significance hazard. The Eastern Pondera Zone (108) and Northern Rocky Mountain Front Zones (570) experienced a significant number of high wind and strong wind events. Additionally, Pondera County experienced 36 thunderstorm wind events, but no tornadoes, from 1950 to March 2022. Despite the relatively low number of historic events in Pondera County when compared to the rest of the region, Pondera County experienced the second greatest number of total losses from these events. The most damaging wind event that occurred in the county was recorded on June 6<sup>th</sup>, 1994, and resulted in \$5,000,000 in property damages and \$500,000 in crop damages. Due to the regional nature of these events, all jurisdictions in the county are equally vulnerable to tornado and wind events, although it should be noted that the county will experience a greater frequency of wind events than tornado events based on historic records.

Refer to Chapter 4 for a discussion of the tornadoes and windstorms risk relative to Pondera County and the Central Region.

### M.4.13 Transportation Accidents

Pondera County ranked transportation accidents as an overall high significance. The Montana Department of Transportation reported 441 roadway crashes from 2016-2020 in the county. While transportation accidents can occur along any type of transportation route in the county, accidents are more likely to occur along major roadways such as US Highway 89 and Interstate 15, which run through the county. Additionally, the City of Conrad has a small airport.

Refer to Chapter 4 for a discussion of the transportation accident risk relative to Pondera County and the Central Region.

### M.4.14 Volcanic Ash

All jurisdictions in the Central Region and all jurisdictions within Pondera County ranked volcanic ash as an overall low significance hazard. Vulnerability throughout the county is largely uniform and dependent on the scale of volcanic activity impacting the region. Refer to Chapter 4 for a discussion of the volcanic ash risk relative to Pondera County and the Central Region.

### M.4.15 Wildfire

Pondera County ranked wildfire as a high significance hazard, while the Central Region as a whole ranked this hazard medium. There have been two FEMA disaster declarations due to fire in the County since 2000, DR-1340 in August of 2000 and DR- 5212 in September of 2017. The CPT also noted a recent grassfire which resulted in two deaths.

A vulnerability analysis was conducted for Pondera County to quantify the number and value of structures most vulnerable to wildfire in the county, as well as estimate the population living in these areas. According to the analysis, approximately 85% of residents reside in areas of high, very high, or extreme wildfire risk. Almost half of these residents reside in the City of Conrad, with the largest cluster of population residing in the very high wildfire risk zone. Table M-15 below displays the wildfire risk throughout Pondera County.

Table M-15 below also summarizes the estimated exposed value of improvements in each wildfire risk category. Of the 4,813 properties at risk, 88% of total structures are residential and 9% of total structures are agricultural. See Chapter 4 in the base plan for details on the methodology of this analysis.

At Risk Rating	Jurisdiction	Improved Parcels	Improved Value	Content Value	Total Value	Population
At Risk to	Blackfeet Tribe	2	\$175,600	\$87,800	\$263,400	6
Extreme	City of Conrad	11	\$864,254	\$450,832	\$1,315,086	28
Wildfire	Pondera County	12	\$752,982	\$376,491	\$1,129,473	33
Hazards	Total	25	\$1,792,836	\$915,123	\$2,707,959	66
At Risk	Blackfeet Tribe	4	\$512,500	\$390,170	\$902,670	3
to <b>Very</b> High	City of Conrad	1,015	\$146,499,192	\$86,900,012	\$233,399,204	2,703
Wildfire Hazards	City of Valier	345	\$34,243,461	\$18,055,583	\$52,299,044	916
Tiazarus	Pondera County	218	\$23,053,389	\$18,294,235	\$41,347,624	553
	Total	1,582	\$204,308,542	\$123,640,000	\$327,948,542	4,175
At Risk	Blackfeet Tribe	8	\$1,592,180	\$1,592,180	\$3,184,360	0
to <b>High</b> Wildfire	City of Conrad	18	\$4,579,345	\$3,177,363	\$7,756,708	47
Hazards	City of Valier	1	\$23 <i>,</i> 450	\$11,725	\$35,175	3
	Pondera County	359	\$63,932,855	\$49,837,383	\$113,770,238	523
	Total	386	\$70,127,830	\$54,618,650	\$124,746,480	572
	Grand Total	1,993	\$276,229,208	\$179,173,773	\$455,402,981	4,813

Table M-15	Pondera Count	/ Parcels at Risk to Wildfire by	y Jurisdiction and Risk Rating

Source: MSDI 2022, MWRA


Table M-16 summarizes the potential impact of wildfire on critical facilities and lifelines in Pondera County and its associated jurisdictions. The table highlights the type and number of facilities in each jurisdiction in the County that are in Low/Moderate, High, Very High, or Extreme Wildfire risk areas. See Chapter 4 for the methodology of the critical facilities at risk analysis.

Table M-16	Pondera County Critical Facilities at Risk to Wildfire Hazards by Jurisdiction, Facility
	Type, and Risk Rating

At Risk Rating	Jurisdiction	Communications	Energy	Food, Water, Shelter	Hazardous Materials	Health & Medical	Safety & Security	Transportation	Total
At Risk to <b>Extreme</b> Wildfire	Pondera County	1	-	-	-	1	4	1	7
Hazards	Total	1	0	0	0	1	4	1	7
At Risk to <b>Very</b> High Wildfire	City of Conrad	-	1	2	-	1	10	-	14
Hazards	City of Valier	-	-	2	-	1	5	-	8
	Pondera County	11	13	1	-	-	6	16	47

At Risk Rating	Jurisdiction	Communications	Energy	Food, Water, Shelter	Hazardous Materials	Health & Medical	Safety & Security	Transportation	Total
	Total	11	14	5	0	2	21	16	69
At Risk to <b>High</b> Wildfire Hazards	Pondera County	-	-	-	-	-	-	33	33
	Total	0	0	0	0	0	0	33	33
At Risk to	City of Valier	-	-	-	-	_	-	1	1
Medium/Low Wildfire Hazards	Pondera County	2	2	3	-		1	47	55
	Total	2	2	3	0	0	1	48	56

Source: HIFLD 2022, MT DES, NBI, MWRA




Pondera County, Montana,

# Community Wildfire Protection Plan

# May 14<sup>th</sup>, 2007

**Vision:** Institutionalize and promote a countywide hazard mitigation ethic through leadership, professionalism, and excellence, leading the way to a safe, sustainable Pondera County.



This plan was developed by the Pondera County Community Wildfire Protection Plan Committee in cooperation with Northwest Management, Inc., P.O. Box 565, Helena, MT 59624, Phone: (406) 442-7555, Fax: (406) 495-9605, www.Consulting-Foresters.com

# Acknowledgments

This Community Wildfire Protection Plan represents the efforts and cooperation of a number of organizations and agencies; through the commitment of people working together to improve the preparedness for wildfire events while reducing factors of risk.



To obtain original copies of this plan contact:

Pondera County Commissioner's Office Pondera County Courthouse 20 4<sup>th</sup> Avenue SW Conrad, Montana 59425

# **Table of Contents**

1         INTRODUCTION         1           1.1         GOALS AND GUIDING PEINCPLES.         2           1.1.1         Foderal Emergency Management Agency Philosophy         2           1.1.2         Additional State and Federal Guidelines Adopted         2           1.1.2.1         Motania Findorsement of the National Fire Plan.         3           1.1.2.1         Motania Findorsement of the National Fire Plan.         4           1.1.2.2         Compt Willand Fire Intergency Planning Committee.         5           1.1.2.1         Motania Sindorsement of the National Fire Plan.         4           1.1.2.2         Conceptual Approxeb.         7           1.1.2.4         Healty Fire Mitaging Communities at Risk.         66           1.1.2.3.1         Identifying and Prioritizing Communities at Risk.         66           1.1.3.1         Pondera County Fire Mitaginon Planning Effort and Philosophy.         9           1.1.3.1         Pondera County Fire Mitaginon Planning Effort and Philosophy.         9           1.1.3.2         Vison Statement.         9         9           1.1.3.2         Pondera County Fire Mitaginon Planning Communities at Risk.         10           CHAPTER 2: PLANNING ROCESS         11         11           2.1         Descurprinon or THE PLANNING PROCESS	CHAPTER I: OVERVIEW OF THIS PLAN AND ITS DEVELOPMENT			
1.1.1       Federal Emergency Management Agency Philosophy.       2         1.1.2       Additional State and Federal Guidelines Adopted       2         1.1.2.1       Montana's Endorsement of the National Fire Plan.       3         1.1.2.1       Montana's Endorsement of the National Fire Plan.       4         1.1.2.1       County Wildland Fire Interagency Planning Committee       5         1.1.2.3.1       Identifying and Prioritizing Communities at Risk.       6         1.1.3.2.1       Conceptual Approach.       7         1.1.3.2.4       Healthy Forests Restoration Act       8         1.1.3.1       Local Guidelines and Integration with Other Efforts.       9         1.1.3.1.4       Mission Statement.       9         1.1.3.1.7       Sodata County Pre-Disaster Mitigation Planning Effort and Philosophy.       9         1.1.3.1.2       Vision Statement.       9         1.1.3.1.3       Fondera County Pre-Disaster Mitigation Plan.       10         CHAPTER 2: PLANNING PROCESS.       11         2.2       Committee Meeting Notes       13         2.2.1.1       DESCRPTION OF THE PLANNING PROCESS.       11         2.2       Committee Meeting Notes       13         2.2.2.1.1       Committee Meeting Notes       13         2.2.2	1	INTRODUCTION	1	
1.1.1       Federal Emergency Management Agency Philosophy.       2         1.1.2       Additional State and Federal Guidelines Adopted       2         1.1.2.1       Montana's Endorsement of the National Fire Plan.       3         1.1.2.1       Montana's Endorsement of the National Fire Plan.       4         1.1.2.1       County Wildland Fire Interagency Planning Committee.       5         1.1.2.2.1       County Wildland Fire Interagency Planning Committee.       5         1.1.2.3.1       Identifying and Prioritizing Communities at Risk.       6         1.1.3.2       Conceptual Approach       7         1.1.3.2       Conceptual Approach       7         1.1.3.4       Healthy Forests Restoration Act       8         1.1.3       Local Guidelines and Integration with Other Efforts       9         1.1.3.1       Vision Statement       9         1.1.3.1       Vision Statement       9         1.1.3.2       Pondera County Pre-Disaster Mitigation Plan       10         CHAPTER 2: PLANNING PROCESS       11         2       DOCUMENTING THE PLANNING PROCESS       11         2.1       Decourber admits       13         2.2.2.1       Committee Meeting Notes       13         2.2.2.1       Committee Meeting Notes       <		1.1 GOALS AND GUIDING PRINCIPLES	2	
1.1.2.1       Notional S Endorsement of the National Fire Plan.       4         1.1.2.2       Northern Rockies Coordinating Group       5         1.1.2.2       Northern Rockies Coordinating Group       5         1.1.2.3       National Association of State Foresters       5         1.1.2.3       Identifying and Prioritizing Communities at Risk       6         1.1.2.3.1       Identifying and Prioritizing Communities at Risk       6         1.1.2.4       Healthy Forests Restoration Act       7         1.1.2.4       Healthy Torests Restoration Act       8         1.1.3       Local Guidelines and Integration with Other Efforts.       9         1.1.3.1       Mission Statement       9         1.1.3.1.1       Mission Statement       9         1.1.3.2       Pondera County Pre-Disaster Mitigation Plan       10         CHAPTER 2: PLANNING PROCESS       11         2       DOCUMENTING THE PLANNING PROCESS       11         2.1       DESCRIPTION OF THE PLANNING PROCESS       11         2.2.1       Geneticing Notes       13         2.2.2.1       Committee Meeting Notes       13         2.2.2.1       Geneticing Notes       13         2.2.2.1       Notember 14 <sup>th</sup> 2006 - Pondera County Courthouse       13				
1.1.2.1.1       Monten Rockies Coordinating Group       5         1.1.2.2.1       County Wildland Fire Interagency Planning Committee       5         1.1.2.3.1       National Association of State Proseters       66         1.1.2.3.1       Identifying and Prioritizing Communities at Risk.       66         1.1.2.3.2       Conceptual Approach       7         1.1.2.4       Healthy Drests Restoration Act       8         1.1.3       Local Guidelines and Integration with Other Efforts.       9         1.1.3.1       Pondera County Fire Mitigation Planning Effort and Philosophy       9         1.1.3.1       Pondera County Fire Mitigation Planning Effort and Philosophy       9         1.1.3.1.2       Vision Statement       9         1.1.3.2       Pondera County Fire Mitigation Planning Effort and Philosophy       9         1.1.3.1.2       Vision Statement       9         1.1.3.2       Pondera County Pre-Disaster Mitigation Plan       10         CHAPTER 2: PLANNING PROCESS       11       11         2.1       DESCRIPTION OF THE PLANNING PROCESS       11         2.1       DESCRIPTION OF THE PLANNING PROCESS       11         2.2       Committee Meetings Notes       13         2.2.2.1       Schember 14 <sup>a</sup> , 2006 - Pondera County Courthouse <td< td=""><td></td><td></td><td></td></td<>				
1.12.2       Northern Rockies Coordinating Group       5         1.12.3       National Association of State Foresters       6         1.12.3.1       Identifying and Prioritizing Communities at Risk.       6         1.12.3.2       Conceptual Approach.       7         1.12.4       Healthy Forests Restoration Act       8         1.13.1       Local Guidelines and Integration with Other Efforts.       9         1.13.1       Docal Cuinelines and Integration with Other Efforts.       9         1.13.1       Mission Statement.       9         1.13.1       Joins Statement.       9         1.13.2       Pondera County Pre-Disaster Mitigation Plan       10         CHAPTER 2: PLANNING PROCESS       11         2       DOCUMENTING THE PLANNING PROCESS       11         2.1       Description OF THE PLANNING PROCESS       11         2.2       Committee Meeting Notes       13         2.2.1       Multi-Jurisdictional Participation       12         2.2.1       Committee Meeting Notes       13         2.2.2.1.2       Committee Meeting Notes       13         2.2.2.1.4       January 23 <sup>rd</sup> 2007 - Pondera County Courthouse       13         2.3.2.1.1       Storee Pr <sup>m</sup> 2006 - Pondera County Courthouse       13 </td <td></td> <td></td> <td></td>				
1.1.2.1       County Wildland Fire Interagency Planning Committee.       5         1.1.2.3       National Association of State Foresters       6         1.1.2.3.1       Identifying and Prioritizing Communities at Risk.       6         1.1.2.3.2       Conceptual Approach.       7         1.1.2.4       Healthy Forests Restoration Act.       8         1.1.3       Local Ouidelines and Integration with Other Efforts.       9         1.1.3.1       Pondera County Fire Militagiaton Planning Effort and Philosophy       9         1.1.3.1.2       Wision Statement       9         1.1.3.1.3       Goals       9         1.1.3.1.4       Wision Statement       9         1.1.3.1.5       Vision Statement       9         1.1.3.1.3       Ordera County Pre-Disaster Mitigation Plan       10         CHAPTER 2: PLANNING PROCESS         11       2.1       DISCRIPTION OF THE PLANNING PROCESS       11         2.1       DESCRIPTION OF THE PLANNING PROCESS       11         2.1       DESCRIPTION OF THE PLANNING PROCESS       11         2.2.1       Committee Meetings Notes       13         2.2.2.1       Committee Meeting Notes       13         2.2.2.1       Committee Meeting Notes       13				
1.12.3       National Association of State Poresters       6         1.12.3.1       Identifying and Prioritzing Communities at Risk.       7         1.12.4       Healthy Forests Restoration Act       7         1.13.1       Decode Guidelines and Integration with Other Efforts.       9         1.13.1       Pondera County Fire Mitigation Planning Effort and Philosophy.       9         1.13.1       Otion Statement.       9         1.13.1       Otion Statement.       9         1.13.2       Pondera County Pre-Disaster Mitigation Plan       10         CHAPTER 2: PLANNING PROCESS       11         2       DOCUMENTING THE PLANNING PROCESS       11         2.1       Description or The PLANNING PROCESS       11         2.2       Committee Meetings       13         2.2.1       Committee Meetings       13         2.2.2.1       Committee Meeting Notes       13         2.2.2.1       Committee Meeting Notes       13         2.2.2.1.2       Control Tell       Control County Courthouse         2.2.2.1				
1.1.2.3.1       Identifying and Prioritizing Communities at Risk.       6         1.1.2.3.2       Conceptual Approach		1.1.2.2.1 County Wildland Fire Interagency Planning Committee		
1.1.2.32       Conceptual Approach       7         1.1.2.4       Healthy Forests Restoration Act       8         1.1.3       Local Guidelines and Integration with Other Efforts       9         1.1.3.1       Dondera County Fire Mitigation Planning Effort and Philosophy       9         1.1.3.1       Wission Statement       9         1.1.3.1       Vision Statement       9         1.1.3.2       Pondera County Pre-Disaster Mitigation Plan       10         CHAPTER 2: PLANNING PROCESS       11         2       DOCUMENTING THE PLANNING PROCESS       11         2.1       Description of The PLANNING PROCESS       11         2.2       Committee Meetings       13         2.2.1       Committee Meetings       13         2.2.2       Committee Meetings       13         2.2.2.1       Schember 14 <sup>4</sup> , 2006 - Pondera County Courthouse       15         2.2.2.1.2       Color 24 <sup>4</sup> , 2006 - Pondera County Courthouse       15         2.2.2.1.3       November 27 <sup>4</sup> , 2006 - Pondera County Courthouse       16         2.2.2.1.4       Joury 23 <sup>4</sup> , 2007 - Pondera County Courthouse       16         2.3.1       News Releases       19         2.3.1       News Releases       19         2.3.2 <t< td=""><td></td><td></td><td></td></t<>				
1.1.2.4       Healthy Forests Restoration Act.       8         1.1.3       Local Guidelines and Integration with Other Efforts.       9         1.1.3.1       Pondera County Fire Mitigation Planning Effort and Philosophy       9         1.1.3.1       Mission Statement       9         1.1.3.12       Vision Statement       9         1.1.3.12       Ondors Statement       9         1.1.3.12       Vision Statement       10         CHAPTER 2: PLANNING PROCESS       11         2       DOCUMENTING THE PLANNING PROCESS       11         2.1       DESCRIPTION OF THE PLANNING PROCESS       11         2.2.1       Multi-Jurisdictional Participation       12         2.2.2       Committee Meetings       13         2.2.2.1       Statemberl 44 <sup>10</sup> , 2006 - Pondera County Courthouse       13         2.2.2.1.1       Spetemberl 44 <sup>10</sup> , 2006 - Pondera County Courthouse       15         2.2.2.1.2       October 2 <sup>271</sup> , 2006 - Pondera County Courthouse       18         2.3.1       News Releases       19         2.3.1       News Releases       19         2.3.2       Public Mail Survey       20         2.3.3       Continued Public Involvement       28         2.3.4       Documented Review				
1.1.3       Local Guidelines and Integration With Other Efforts.       9         1.1.3.1       Pondera County Fire Mitigation Planning Effort and Philosophy.       9         1.1.3.1.1       Mission Statement.       9         1.1.3.1.2       Vision Statement.       9         1.1.3.1.3       Goals.       9         1.1.3.2       Pondera County Pre-Disaster Mitigation Plan       10         CHAPTER 2: PLANNING PROCESS       11         2       DOCUMENTING THE PLANNING PROCESS       11         2.1       DESCRIPTION OF THE PLANNING PROCESS       11         2.2       THE PLANNING TEAM       11         2.2.1       Multi-Jurisdictional Participation       12         2.2.2       Committee Meetings       13         2.2.2.1       Souther 2 <sup>th</sup> , 2006 - Pondera County Courthouse       15         2.2.2.1.3       Notwebre 2 <sup>th</sup> , 2006 - Pondera County Courthouse       16         2.2.2.1.4       January 23 <sup>th</sup> , 2007 - Pondera County Courthouse       16         2.3.2.1       Souther 2 <sup>th</sup> , 2006 - Pondera County Courthouse       18         2.3       Public Mail Survey       20       20         2.3.1       News Releases.       19         2.3.2.1       Souther 2 <sup>th</sup> , 2006 - Pondera County Courthouse       28 </td <td></td> <td></td> <td></td>				
11.3.1.1       Mission Statement.       9         1.1.3.1.2       Vision Statement.       9         1.1.3.2       Pondera County Pre-Disaster Mitigation Plan       10         CHAPTER 2: PLANNING PROCESS       11         2       DOCUMENTING THE PLANNING PROCESS       11         2.1       DESCRIPTION OF THE PLANNING PROCESS       11         2.2       THE PLANNING TEAM       11         2.2.1       Multi-Jurisdictional Participation       12         2.2.2.1       Committee Meetings       13         2.2.2.1       September 14 <sup>th</sup> 2006 – Pondera County Courthouse       13         2.2.2.1.1       September 14 <sup>th</sup> 2006 – Pondera County Courthouse       15         2.2.2.1.2       October 2 <sup>th</sup> 2006 – Pondera County Courthouse       16         2.2.2.1.3       November 2 <sup>th</sup> 2006 – Pondera County Courthouse       18         2.3.1       News Releases       19         2.3.1       News Releases       19         2.3.2       Public INVOLVEMENT       19         2.3.3       Public Mail Survey       20         2.3.1       Survey Results       21         2.3.3       Public Involvement       28         2.3.4       Documented Review Process.       28		1.1.3 Local Guidelines and Integration with Other Efforts	9	
1.1.3.1.2       Vision Statement.       9         1.1.3.1.3       Goals       99         1.1.3.2       Pondera County Pre-Disaster Mitigation Plan       10         CHAPTER 2: PLANNING PROCESS       11         2       DOCUMENTING THE PLANNING PROCESS       11         2.1       DESCRIPTION OF THE PLANNING PROCESS       11         2.2       THE PLANNING TEAM       11         2.2.1       Multi-Jurisdictional Participation       12         2.2.2       Committee Meetings       13         2.2.2.1       Continitee Meeting Notes       13         2.2.2.1       September 14 <sup>th</sup> , 2006 – Pondera County Courthouse       13         2.2.2.1.3       November 27 <sup>th</sup> , 2006 – Pondera County Courthouse       16         2.2.2.1.4       January 23 <sup>th</sup> , 2007 – Pondera County Courthouse       18         2.3       PUBLIC INVOLVEMENT.       19         2.3.1       News Releases       19         2.3.2       Public Mail Survey       20         2.3.3       Public Involvement       28         2.3.4       January 23 <sup>th</sup> , 2007 – Pondera County Courthouse       23         2.3.4       January 23 <sup>th</sup> , 2007 – Pondera County Courthouse       19         2.3.1       News Releases       20 <td></td> <td></td> <td></td>				
1.1.3.1       Goals       9         1.1.3.2       Pondera County Pre-Disaster Mitigation Plan       10         CHAPTER 2: PLANNING PROCESS       11         2       DOCUMENTING THE PLANNING PROCESS       11         2.1       DESCRIPTION OF THE PLANNING PROCESS       11         2.2       The PLANNING TAM       11         2.2.1       Multi-Jurisdictional Participation       12         2.2.2       Committee Meeting Notes       13         2.2.2.1       Committee Meeting Notes       13         2.2.2.1       September 14 <sup>th</sup> , 2006 – Pondera County Courthouse       13         2.2.2.1.3       November 27 <sup>al</sup> , 2006 – Pondera County Courthouse       15         2.2.2.1.4       January 23 <sup>dl</sup> , 2007 – Pondera County Courthouse       16         2.2.2.1.3       November 27 <sup>al</sup> , 2006 – Pondera County Courthouse       16         2.2.2.1.4       January 23 <sup>dl</sup> , 2007 – Pondera County Courthouse       16         2.2.2.1.3       November 27 <sup>al</sup> , 2006 – Pondera County Courthouse       18         2.3       PUBLIC INVOLVEMENT.       19         2.3.1       News Releases       19         2.3.2       Public Mail Survey       20         2.3.3       Continued Public Involvement       28         CHAP				
1.1.3.2       Pondera County Pre-Disaster Mitigation Plan       10         CHAPTER 2: PLANNING PROCESS       11         2       DOCUMENTING THE PLANNING PROCESS       11         2.1       DESCRIPTION OF THE PLANNING PROCESS       11         2.2       THE PLANNING TEAM       11         2.2.1       Multi-Jurisdictional Participation       12         2.2.2       Committee Meetings       13         2.2.2.1       Committee Meeting Notes       13         2.2.2.1.2       Cotober 2 <sup>ndl</sup> , 2006 – Pondera County Courthouse       13         2.2.2.1.3       November 2 <sup>ndl</sup> , 2006 – Pondera County Courthouse       16         2.2.2.1.4       January 2 <sup>3dl</sup> , 2007 – Pondera County Courthouse       18         2.3       PUBLIC INVOLVEMENT       19         2.3.1       News Releases       19         2.3.2       Public Mail Survey       20         2.3.3       Public Meetings       21         2.3.4       Documented Review Process.       28         2.3.5       Continued Public Involvement       28         CHAPTER 3: COUNTY CHARACTERISTICS & RISK ASSESSMENT       29         3.1       LOCATION AND AND FORMS.       29         3.2       LocATION AND LAND FORMS.       29				
CHAPTER 2: PLANNING PROCESS.       11         2       DOCUMENTING THE PLANNING PROCESS       11         2.1       DESCRIPTION OF THE PLANNING PROCESS       11         2.2       THE PLANNING TEAM       11         2.2.1       Multi-Jurisdictional Participation       12         2.2.2       Committee Meetings       13         2.2.2.1       Committee Meeting Notes       13         2.2.2.1       Sommittee Meeting Notes       13         2.2.2.1.2       October 2 <sup>ad</sup> , 2006 – Pondera County Courthouse       13         2.2.2.1.3       November 27 <sup>th</sup> , 2006 – Pondera County Courthouse       16         2.2.2.1.4       January 23 <sup>rd</sup> , 2007 – Pondera County Courthouse       16         2.2.2.1.4       January 23 <sup>rd</sup> , 2007 – Pondera County Courthouse       18         2.3       Public INVOLVEMENT       19         2.3.1       News Releases       20         2.3.2       Public Mail Survey       20         2.3.3       Public Involvement       28         2.3       Public Meetings       23         2.3.4       Doccumented Review Process.       28         2.3.5       Continued Public Involvement       28         CHAPTER 3: COUNTY CHARACTERISTICS & RISK ASSESSMENT       29 <td></td> <td></td> <td></td>				
2         DOCUMENTING THE PLANNING PROCESS         11           2.1         DESCRIPTION OF THE PLANNING PROCESS         11           2.2         THE PLANNING TEAM         11           2.2.1         THE PLANNING TEAM         12           2.2.2         Committee Meetings         13           2.2.2.1         Committee Meeting Notes         13           2.2.2.1         September 14 <sup>th</sup> , 2006 – Pondera County Courthouse         15           2.2.2.1.2         October 2 <sup>th</sup> , 2006 – Pondera County Courthouse         16           2.2.2.1.3         November 27 <sup>th</sup> , 2006 – Pondera County Courthouse         16           2.2.2.1.4         January 33 <sup>rd</sup> , 2007 – Pondera County Courthouse         18           2.3         PUBLIC INVOLVEMENT         19           2.3.1         News Releases         19           2.3.2         Public Meetings         20           2.3.3         Public Meetings         21           2.3.4         Documented Review Process.         28           2.3.5         Continued Review Process.         28           CHAPTER 3: COUNTY CHARACTERISTICS & RISK ASSESSMENT         29           3.2         DESCRIPTION OF PONDERA COUNTY         29           3.2.1         Denomership.         29				
2.1       DESCRIPTION OF THE PLANNING PROCESS       11         2.2       THE PLANNING TEAM       11         2.2.1       Multi-Jurisdictional Participation       12         2.2.2       Committee Meetings       13         2.2.2.1       Committee Meeting Notes       13         2.2.2.1.1       September 14 <sup>th</sup> , 2006 – Pondera County Courthouse       13         2.2.2.1.2       October 2 <sup>nd</sup> , 2006 – Pondera County Courthouse       16         2.2.2.1.3       November 27 <sup>th</sup> , 2006 – Pondera County Courthouse       16         2.2.2.1.4       January 23 <sup>rd</sup> , 2007 – Pondera County Courthouse       18         2.3       PUBLIC INVOLVEMENT       19         2.3.1       News Releases       19         2.3.2       Public Mail Survey       20         2.3.2.1       Survey Results       21         2.3.3       Public Meetings       23         2.3.4       Documented Review Process       28         2.3.5       Continued Public Involvement       28         2.3.5       Continued Public Involvement       29         3.1       LOCATION AND AREA DESCRIPTION       29         3.2       DESCRIPTION OF PONDERA COUNTY       29         3.2.1       Demographics       29	CI	HAPTER 2: PLANNING PROCESS	11	
2.2       THE PLANNING TEAM       11         2.2.1       Multi-Jurisdictional Participation       12         2.2.2       Committee Meeting Notes       13         2.2.2.1       Committee Meeting Notes       13         2.2.2.1.1       September 14 <sup>th</sup> , 2006 – Pondera County Courthouse       13         2.2.2.1.2       October 2 <sup>nd</sup> , 2006 – Pondera County Courthouse       15         2.2.2.1.3       November 27 <sup>nd</sup> , 2006 – Pondera County Courthouse       16         2.2.2.1.4       January 23 <sup>rd</sup> , 2007 – Pondera County Courthouse       16         2.2.2.1.4       January 23 <sup>rd</sup> , 2007 – Pondera County Courthouse       18         2.3       PUBLIC INVOLVEMENT       19         2.3.1       News Releases       19         2.3.2       Public Mail Survey       200         2.3.2       Public Meetings       23         2.3.4       Documented Review Process       28         2.3.5       Continued Public Involvement       28         CHAPTER 3: COUNTY CHARACTERISTICS & RISK ASSESSMENT       29         3.1       LOCATION AND LAND FORMS       29         3.2       Description OF PONDERA COUNTY       29         3.2.1       Demographics       29         3.2.2       Economy	2	DOCUMENTING THE PLANNING PROCESS	11	
2.2       THE PLANNING TEAM       11         2.2.1       Multi-Jurisdictional Participation       12         2.2.2       Committee Meeting Notes       13         2.2.2.1       Committee Meeting Notes       13         2.2.2.1.1       September 14 <sup>th</sup> , 2006 – Pondera County Courthouse       13         2.2.2.1.2       October 2 <sup>nd</sup> , 2006 – Pondera County Courthouse       15         2.2.2.1.3       November 2 <sup>nd</sup> , 2006 – Pondera County Courthouse       16         2.2.2.1.4       January 23 <sup>rd</sup> , 2007 – Pondera County Courthouse       16         2.2.2.1.4       January 23 <sup>rd</sup> , 2007 – Pondera County Courthouse       18         2.3       PUBLIC INVOLVEMENT       19         2.3.1       News Releases       19         2.3.2       Public Mail Survey       200         2.3.2       Survey Results       21         2.3.3       Public Meetings       23         2.3.4       Documented Review Process       28         2.3.5       Continued Public Involvement       28         CHAPTER 3: COUNTY CHARACTERISTICS & RISK ASSESSMENT       29         3.1       LOCATION AND LAND FORMS       29         3.2       Description OF PONDERA COUNTY       29         3.2.1       Demographics		2.1 DESCRIPTION OF THE PLANNING PROCESS	11	
2.2.1       Multi-Jurisdictional Participation       12         2.2.2       Committee Meetings       13         2.2.2.1       Committee Meeting Notes       13         2.2.2.1.1       September 14 <sup>th</sup> , 2006 – Pondera County Courthouse       13         2.2.2.1.2       October 2 <sup>nd</sup> , 2006 – Pondera County Courthouse       15         2.2.2.1.3       November 2 <sup>nd</sup> , 2006 – Pondera County Courthouse       16         2.2.2.1.4       January 2 <sup>nd</sup> , 2007 – Pondera County Courthouse       18         2.3       PUBLIC INVOLVEMENT       19         2.3.1       News Releases       19         2.3.2       Public Mail Survey       20         2.3.2.1       Survey Results       21         2.3.3       Public Meetings       23         2.3.4       Documented Review Process       28         2.3.5       Continued Public Involvement       28         2.3.6       COUNTY CHARACTERISTICS & RISK ASSESSMENT       29         3.1       LOCATION AND LAND FORMS       29         3.2       DESCRIPTION OF PONDERA COUNTY       29         3.2.1       Demographics       29         3.2.2       Economy       29         3.2.4       Climate       30         3.2.5				
2.2.2       Committee Meetings       13         2.2.2.1       Committee Meeting Notes       13         2.2.2.1.1       September 14 <sup>th</sup> , 2006 – Pondera County Courthouse       13         2.2.2.1.2       October 2 <sup>nd</sup> , 2006 – Pondera County Courthouse       15         2.2.2.1.3       November 27 <sup>th</sup> , 2006 – Pondera County Courthouse       16         2.2.2.1.4       January 23 <sup>rd</sup> , 2007 – Pondera County Courthouse       18         2.3       PUBLIC INVOLVEMENT       19         2.3.1       News Releases       20         2.3.2.1       Survey Results       20         2.3.2.1       Survey Results       21         2.3.3       Public Meetings       23         2.3.4       Documented Review Process.       28         2.3.5       Continued Public Involvement       28         CHAPTER 3: COUNTY CHARACTERISTICS & RISK ASSESSMENT       29         3.1       LocATION AND LAND FORMS       29         3.2.1       Demographics       29         3.2.2       Economy       29         3.2.3       Land Ownership       29         3.2.4       Deumographics       30         3.2.5.1       Blackfeet Indian Reservation       32         3.2.5.2       Na				
2.2.2.1       Committee Meeting Notes       13         2.2.2.1.1       September 14 <sup>th</sup> , 2006 – Pondera County Courthouse       15         2.2.2.1.2       October 2 <sup>nd</sup> , 2006 – Pondera County Courthouse       15         2.2.2.1.3       November 27 <sup>th</sup> , 2006 – Pondera County Courthouse       16         2.2.2.1.4       January 23 <sup>rd</sup> , 2007 – Pondera County Courthouse       18         2.3       PUBLIC INVOLVEMENT       19         2.3.1       News Releases       20         2.3.2       Public Mail Survey       20         2.3.2.1       Survey Results       21         2.3.3       Public Meetings       23         2.3.4       Documented Review Process.       28         2.3.5       Continued Public Involvement       28         CHAPTER 3: COUNTY CHARACTERISTICS & RISK ASSESSMENT       29         3.1       LocATION AND LAND FORMS       29         3.2       Description of PONDERA COUNTY       29         3.2.1       Demographics       29         3.2.2       Economy       29         3.2.4       Climate       30         3.2.5.1       Blackfeet Indian Reservation       32         3.2.5.2       National Register of Historic Places       32		1		
2.2.2.1.2       October 2 <sup>nd</sup> , 2006 – Pondera County Courthouse       15         2.2.2.1.3       November 27 <sup>th</sup> , 2006 – Pondera County Courthouse       16         2.2.2.1.4       January 23 <sup>rd</sup> , 2007 – Pondera County Courthouse       18         2.3       PUBLIC INVOLVEMENT.       19         2.3.1       News Releases       19         2.3.2       Public Mail Survey       20         2.3.2.1       Survey Results       21         2.3.3       Public Meetings       23         2.3.4       Documented Review Process.       28         2.3.5       Continued Public Involvement       28         CHAPTER 3: COUNTY CHARACTERISTICS & RISK ASSESSMENT         29       3.1       LOCATION AND LAND FORMS       29         3.1       LOCATION AND LAND FORMS       29         3.2       DESCRIPTION OF PONDERA COUNTY       29         3.2.1       Demographics       29         3.2.2       Economy       29         3.2.4       Climate       30         3.2.5       National Reservation       32         3.2.5.1       Blackfeet Indian Reservation       32         3.2.5.2       National Register of Historic Places       32         3.2.6.1 <t< td=""><td></td><td>2.2.2.1 Committee Meeting Notes</td><td>13</td></t<>		2.2.2.1 Committee Meeting Notes	13	
2.2.2.1.3       November 27 <sup>th</sup> . 2006 – Pondera County Courthouse       16         2.2.2.1.4       January 23 <sup>rd</sup> , 2007 – Pondera County Courthouse       18         2.3       PUBLIC INVOLVEMENT				
2.2.2.1.4       January 23 <sup>rd</sup> , 2007 – Pondera County Čourthouse       18         2.3       PUBLIC INVOLVEMENT.       19         2.3.1       News Releases       19         2.3.2       Public Mail Survey       20         2.3.2.1       Survey Results       21         2.3.3       Public Meetings       23         2.3.4       Documented Review Process       28         2.3.5       Continued Public Involvement       28         CHAPTER 3: COUNTY CHARACTERISTICS & RISK ASSESSMENT       29         3.1       LOCATION AND AREA DESCRIPTION       29         3.1       LOCATION AND LAND FORMS       29         3.2.1       Demographics       29         3.2.1       Demographics       29         3.2.2       Economy       29         3.2.4       Climate       30         3.2.5.1       Blackfeet Indian Reservation       32         3.2.5.1       Blackfeet of Historic Places       32         3.2.5.2       National Register of Historic Places       32         3.2.6.2       Water Supply       33				
2.3       PUBLIC INVOLVEMENT		2.2.2.1.3 November $27^{\text{tri}}$ . 2006 – Pondera County Courthouse		
2.3.1News Releases192.3.2Public Mail Survey202.3.2.1Survey Results212.3.3Public Meetings232.3.4Documented Review Process282.3.5Continued Public Involvement28CHAPTER 3: COUNTY CHARACTERISTICS & RISK ASSESSMENT293BACKGROUND AND AREA DESCRIPTION293.1LOCATION AND LAND FORMS293.2DESCRIPTION OF PONDERA COUNTY293.2.1Demographics293.2.2Economy293.2.3Land Ownership293.2.4Climate303.2.5Cultural Resources313.2.5.1Blackfeet Indian Reservation323.2.6.1Transportation333.2.6.1Transportation333.2.6.2Water Supply33		2.2.2.1.4 January 23 <sup>-2</sup> , 2007 – Pondera County Courthouse	18	
2.3.2Public Mail Survey202.3.2.1Survey Results212.3.3Public Meetings232.3.4Documented Review Process.282.3.5Continued Public Involvement28CHAPTER 3: COUNTY CHARACTERISTICS & RISK ASSESSMENT293BACKGROUND AND AREA DESCRIPTION.293.1LOCATION AND LAND FORMS3.2DESCRIPTION OF PONDERA COUNTY293.2.1Demographics293.2.2Economy293.2.3Land Ownership.293.2.4Climate303.2.5.1Blackfeet Indian Reservation323.2.5.2National Register of Historic Places323.2.6.1Transportation333.2.6.2Water Supply33				
2.3.2.1Survey Results212.3.3Public Meetings232.3.4Documented Review Process282.3.5Continued Public Involvement28CHAPTER 3: COUNTY CHARACTERISTICS & RISK ASSESSMENT293BACKGROUND AND AREA DESCRIPTION293.1LOCATION AND LAND FORMS293.2DESCRIPTION OF PONDERA COUNTY3.2DESCRIPTION OF PONDERA COUNTY293.2.1Demographics293.2.2Economy293.2.3Land Ownership293.2.4Climate303.2.5.1Blackfeet Indian Reservation323.2.6.1Transportation333.2.6.1Transportation333.2.6.2Water Supply33				
2.3.3Public Meetings232.3.4Documented Review Process282.3.5Continued Public Involvement28CHAPTER 3: COUNTY CHARACTERISTICS & RISK ASSESSMENT3BACKGROUND AND AREA DESCRIPTION293.1LOCATION AND LAND FORMS293.2DESCRIPTION OF PONDERA COUNTY293.2.1Demographics293.2.2Economy293.2.3Land Ownership293.2.4Climate303.2.5.1Blackfeet Indian Reservation323.2.6.1Transportation333.2.6.1Transportation333.2.6.2Water Supply33				
2.3.4Documented Review Process282.3.5Continued Public Involvement28CHAPTER 3: COUNTY CHARACTERISTICS & RISK ASSESSMENT293BACKGROUND AND AREA DESCRIPTION293.1LOCATION AND LAND FORMS293.2DESCRIPTION OF PONDERA COUNTY293.2.1Demographics293.2.2Economy293.2.3Land Ownership293.2.4Climate303.2.5Cultural Resources313.2.5.1Blackfeet Indian Reservation323.2.6Infrastructure333.2.6.1Transportation333.2.6.2Water Supply33		•		
2.3.5Continued Public Involvement28CHAPTER 3: COUNTY CHARACTERISTICS & RISK ASSESSMENT293BACKGROUND AND AREA DESCRIPTION293.1LOCATION AND LAND FORMS293.2DESCRIPTION OF PONDERA COUNTY293.2.1Demographics293.2.2Economy293.2.3Land Ownership293.2.4Climate303.2.5.1Blackfeet Indian Reservation323.2.6Infrastructure333.2.6.1Transportation333.2.6.2Water Supply33				
CHAPTER 3: COUNTY CHARACTERISTICS & RISK ASSESSMENT293BACKGROUND AND AREA DESCRIPTION293.1LOCATION AND LAND FORMS293.2DESCRIPTION OF PONDERA COUNTY293.2.1Demographics293.2.2Economy293.2.3Land Ownership293.2.4Climate303.2.5Cultural Resources313.2.5.1Blackfeet Indian Reservation323.2.6.1Transportation333.2.6.1Transportation333.2.6.2Water Supply33				
3BACKGROUND AND AREA DESCRIPTION293.1LOCATION AND LAND FORMS293.2DESCRIPTION OF PONDERA COUNTY293.2.1Demographics293.2.2Economy293.2.3Land Ownership293.2.4Climate303.2.5Cultural Resources313.2.5.1Blackfeet Indian Reservation323.2.6Infrastructure333.2.6.1Transportation333.2.6.2Water Supply33	~			
3.1LOCATION AND LAND FORMS293.2DESCRIPTION OF PONDERA COUNTY293.2.1Demographics293.2.2Economy293.2.3Land Ownership293.2.4Climate303.2.5Cultural Resources313.2.5.1Blackfeet Indian Reservation323.2.5.2National Register of Historic Places323.2.6Infrastructure333.2.6.1Transportation333.2.6.2Water Supply33	CI	HAPTER 3: COUNTY CHARACTERISTICS & RISK ASSESSMENT	29	
3.2DESCRIPTION OF PONDERA COUNTY.293.2.1Demographics293.2.2Economy293.2.3Land Ownership293.2.4Climate303.2.5Cultural Resources313.2.5.1Blackfeet Indian Reservation323.2.5.2National Register of Historic Places323.2.6Infrastructure333.2.6.1Transportation333.2.6.2Water Supply33	3	BACKGROUND AND AREA DESCRIPTION	29	
3.2.1Demographics293.2.2Economy293.2.3Land Ownership293.2.4Climate303.2.5Cultural Resources313.2.5.1Blackfeet Indian Reservation323.2.5.2National Register of Historic Places323.2.6Infrastructure333.2.6.1Transportation333.2.6.2Water Supply33		3.1 LOCATION AND LAND FORMS	29	
3.2.2Economy293.2.3Land Ownership293.2.4Climate303.2.5Cultural Resources313.2.5.1Blackfeet Indian Reservation323.2.5.2National Register of Historic Places323.2.6Infrastructure333.2.6.1Transportation333.2.6.2Water Supply33				
3.2.3Land Ownership.293.2.4Climate.303.2.5Cultural Resources.313.2.5.1Blackfeet Indian Reservation323.2.5.2National Register of Historic Places323.2.6Infrastructure.333.2.6.1Transportation333.2.6.2Water Supply33				
3.2.4Climate				
3.2.5Cultural Resources313.2.5.1Blackfeet Indian Reservation323.2.5.2National Register of Historic Places323.2.6Infrastructure333.2.6.1Transportation333.2.6.2Water Supply33		•		
3.2.5.1Blackfeet Indian Reservation323.2.5.2National Register of Historic Places323.2.6Infrastructure333.2.6.1Transportation333.2.6.2Water Supply33				
3.2.5.2National Register of Historic Places323.2.6Infrastructure				
3.2.6       Infrastructure				
3.2.6.1         Transportation         33           3.2.6.2         Water Supply         33				
3.2.6.2 Water Supply				
11 5		*		
		11 5		

3.2.7 V	egetation	34
3.3 Ecos	SYSTEMS	35
	S	
	re Mitigation Practices to Maintain Soil Processes	
	ROLOGY	
3.5.1 Fi	re Mitigation Practices to Maintain Hydrologic Processes	37
	QUALITY	
3.6.1 Fi	re Mitigation Practices to Maintain Air Quality	40
CHAPTER 4:	SUMMARIES OF RISK AND PREPAREDNESS	42
	EW	
	DLAND FIRE CHARACTERISTICS	
	eather	
	opography	
	res	
4.1.3.1	Conservation Reserve Program Lands	43
4.2 Will	DFIRE HAZARD PROFILES	
4.2.1 W	ildfire Ignition and Extent Profile	44
4.2.2 N	ational Fire Statistics	
4.2.2.1	Prescribed Burning of Federal Acres	
4.2.2.2	Firefighter Accidents	
4.2.2		
4.2.2		49
4.2.2 4.2.2	1 0	
=.=.	2.4 Montana State Fatanties DFIRE HAZARD ASSESSMENT	
	re Prone Landscapes	
	istoric Fire Regime	
4.3.2 11	General Limitations	
	re Regime Condition Class	
	urrent Fire Severity	
4.3.4.1	Purpose	
4.3.4.2	General Limitations	
4.3.5 O	n-Site Evaluations	58
4.4 Poni	DERA COUNTY CONDITIONS	58
4.5 Poni	DERA COUNTY'S WILDLAND URBAN INTERFACE	59
4.5.1 Pc	otential WUI Treatments	62
4.6 Poni	DERA COUNTY COMMUNITIES AT RISK	62
4.7 Сом	MUNITIES IN PONDERA COUNTY	63
4.7.1 O	verall Fuels Assessment	63
4.7.2 O	verall Mitigation Activities	64
4.7.3 In	dividual Community Assessments	65
4.7.3.1	Conrad	65
4.7.3		65
4.7.3	0 0	
4.7.3		
4.7.3. 4.7.3		
4.7.3		
4.7.3.2	Brady	
4.7.3	5	
4.7.3		
4.7.3		68
4.7.3		
4.7.3		
4.7.3		
4.7.3.3 4.7.3	Dupuyer	
4.7.3		09

4.7.3.3.2 Ingress-Egress	
4.7.3.3.3 Infrastructure	
4.7.3.3.4 Fire Protection	
4.7.3.3.5 Community Risk Assessment	
4.7.3.3.6 Mitigation Activities	
4.7.3.4 Valier	
4.7.3.4.1 Fire Potential	
4.7.3.4.2 Ingress-Egress	
4.7.3.4.3Infrastructure4.7.3.4.4Fire Protection	
<ul><li>4.7.3.4.5 Community Risk Assessment</li><li>4.7.3.4.6 Mitigation Activities</li></ul>	
4.7.3.5 Heart Butte	
4.7.3.5.1 Fire Potential	
4.7.3.5.2 Ingress-Egress	
4.7.3.5.3 Infrastructure	
4.7.3.5.4 Fire Protection	
4.7.3.5.5 Community Risk Assessment	
4.7.3.5.6 Mitigation Activities	
4.8 FIREFIGHTING RESOURCES AND CAPABILITIES	
4.8.1 Rural and City Fire Protection	
4.8.1.1 Pondera County Rural Fire District	
4.8.1.2 City of Conrad Fire Department	
4.8.1.3 Valier Volunteer Fire Department	
4.8.1.4 Heart Butte Volunteer Fire Department	
4.8.1.5 Dupuyer Volunteer Fire Department	
4.8.1.6 Brady Fire Department	
4.8.2 Wildland Fire Protection	
4.8.2.1 U.S. Forest Service – Lewis & Clark National Forest, Rocky Mountain Ranger District	
4.8.2.2 Montana Department of Natural Resources and Conservation, Central Land Office	
4.8.2.3 Bureau of Land Management	
4.9 ISSUES FACING PONDERA COUNTY FIRE PROTECTION	
4.9.1 Rocky Boy's North Central Montana Regional Water System	85
4.9.2 Augmentation of Emergency Water Supplies	86
4.9.3 Recruitment and Retention, Funding, Equipment Needs, Etc	
4.9.4 Missile Silos	
4.9.5 Montana Alberta Tie	
4.9.6 Valier – Conrad Fire Department Boundaries	
4.9.7 Oil and Gas Extraction and Pipelines	
4.9.8 Burlington Northern Railroad	
4.9.9 Fires in Conservation Reserve Program Fields	
C C	
CHAPTER 5: TREATMENT RECOMMENDATIONS	
5 ADMINISTRATION & IMPLEMENTATION STRATEGY	
5.1 PRIORITIZATION OF MITIGATION ACTIVITIES	
5.1.1 Prioritization Scheme	
5.1.1.1 Benefit / Cost	
5.1.1.2 Population Benefit	
5.1.1.3 Property Benefit	
5.1.1.4 Economic Benefit	
5.1.1.5 Vulnerability of the Community	
5.1.1.6 Project Feasibility (Environmentally, Politically & Socially)	
5.1.1.7 Hazard Magnitude/Frequency	
5.1.1.8 Potential for repetitive loss reduction	
5.1.1.9 Potential to mitigate hazards to future development	
5.1.1.10 Potential project effectiveness and sustainability	
5.1.1.11 Final ranking	
5.2 Possible Fire Mitigation Activities	
5.3 WUI SAFETY & POLICY	

5.4 PEOPLE AND STRUCTURES	
5.4.1 Project Information	
5.5 INFRASTRUCTURE	
5.6 RESOURCE AND CAPABILITY ENHANCEMENTS	
5.7 REGIONAL LAND MANAGEMENT RECOMMENDATIONS	
5.7.1 Conservation Reserve Program	
CHAPTER 6: SUPPORTING INFORMATION	
6 SUPPORTING INFORMATION	
6.1 LIST OF TABLES	
6.2 TABLE OF FIGURES	
6.3 SIGNATURE PAGES	
6.3.1 Pondera County Resolution	
6.3.2 City of Conrad Resolution	
6.3.3 Town of Valier Resolution	
6.3.4 Fire Department Representatives	
6.3.5 Representatives of Community Organizations, Federal, and State Agenc	
6.4 GLOSSARY OF TERMS	
6.5 LITERATURE CITED	

# Chapter I: Overview of this Plan and its Development

# 1 Introduction

This Community Wildfire Protection Plan for Pondera County, Montana, is the result of analyses, professional cooperation and collaboration, assessments of wildfire risks and other factors considered with the intent to reduce the potential for wildfires to threaten people, structures, infrastructure, and unique ecosystems in Pondera County, Montana. This Community Wildfire Protection Plan is an amendment to the Pondera County Pre-Disaster Mitigation Plan. The Pondera County Commissioners led the planning team responsible for implementing this project. Agencies and organizations that participated in the planning process included:

- Pondera County Commissioners and County Departments
- Pondera County Disaster and Emergency Services
- Montana Department of Natural Resources and Conservation
- USDI Bureau of Land Management
- USDA Forest Service
- USDI Bureau of Reclamation
- Pondera County Fire District
- City of Conrad
- Town of Valier
- Community of Brady
- Community of Dupuyer
- Community of Heart Butte
- North Central Montana Resource Conservation and Development Council
- Montana Disaster and Emergency Services
- Northwest Management, Inc.

The Pondera County Commissioners and the North Central Montana Resource Conservation and Development Council (RC&D) solicited competitive bids from companies to provide the service of leading the assessment and the writing of the **Pondera County Community Wildfire Protection Plan**. The Commissioners and the RC&D selected Northwest Management, Inc. to provide this service. Northwest Management, Inc. is a professional natural resources consulting firm with an office in Helena, Montana. Established in 1984, NMI provides natural resource management services across the USA. The Project Co-Managers from Northwest Management, Inc. were Tera King and Dr. William Schlosser.

# 1.1 Goals and Guiding Principles

### 1.1.1 Federal Emergency Management Agency Philosophy

Effective November 1, 2004, a Local Hazard Mitigation Plan approved by the Federal Emergency Management Agency (FEMA) is required for Hazard Mitigation Grant Program (HMGP) and Pre-Disaster Mitigation Program (PDM) eligibility. The HMGP and PDM program provide funding, through state emergency management agencies, to support local mitigation planning and projects to reduce potential disaster damages.

The new local hazard mitigation plan requirements for HMGP and PDM eligibility is based on the Disaster Mitigation Act of 2000, which amended the Stafford Disaster Relief Act to promote an integrated, cost effective approach to mitigation. Local hazard mitigation plans must meet the minimum requirements of the Stafford Act-Section 322, as outlined in the criteria contained in 44 CFR Part 201. The plan criteria cover the planning process, risk assessment, mitigation strategy, plan maintenance, and adoption requirements.

FEMA will only review a local hazard mitigation plan submitted through the appropriate State Hazard Mitigation Officer (SHMO). Draft versions of local hazard mitigation plans will not be reviewed by FEMA. FEMA will review the final version of a plan prior to local adoption to determine if the plan meets the criteria, but FEMA will be unable to approve it prior to adoption. In Montana the SHMO is:

Montana Disaster and Emergency Services P.O. Box 4789 - 1900 Williams Street Helena, Montana 59604-4789 Dan McGowen, 841-3911 - FAX: 841-3965

A FEMA designed plan will be evaluated on its adherence to a variety of criteria.

- Adoption by the Local Governing Body
- Multi-jurisdictional Plan Adoption
- Multi-jurisdictional Planning Participation
- Documentation of Planning Process
- Identifying Hazards
- Profiling Hazard Events
- Assessing Vulnerability: Identifying Assets
- Assessing Vulnerability: Estimating Potential Losses
- Assessing Vulnerability: Analyzing Development Trends
- Multi-Jurisdictional Risk Assessment
- Local Hazard Mitigation Goals
- Identification and Analysis of Mitigation Measures
- Implementation of Mitigation Measures
- Multi-Jurisdictional Mitigation Strategy
- Monitoring, Evaluating, and Updating the Plan
- Implementation Through Existing Programs
- Continued Public Involvement

### **1.1.2 Additional State and Federal Guidelines Adopted**

The Community Wildfire Protection Plan will include compatibility with FEMA requirements while also adhering to the guidelines proposed in the National Fire Plan and the Healthy Forests

Restoration Act (2004). This Community Wildfire Protection Plan has been prepared in compliance with:

- The National Fire Plan; A Collaborative Approach for Reducing Wildland Fire Risks to Communities and the Environment 10-Year Comprehensive Strategy Implementation Plan–May 2002.
- Northern Rockies Coordinating Group
- Healthy Forests Restoration Act (2004)
- The Federal Emergency Management Agency's guidelines for a Local Hazard Mitigation Plan as defined in 44 CFR parts 201 and 206, and as related to a fire mitigation plan chapter of a Natural Hazards Mitigation Plan.

"When implemented, the 10-Year Comprehensive Strategy will contribute to reducing the risks of wildfire to communities and the environment by building collaboration at all levels of government." - The NFP 10-Year Comprehensive Strategy August 2001

The objective of combining these four complimentary guidelines is to facilitate an integrated wildland fire risk assessment, identify pre-hazard mitigation activities, and prioritize activities and efforts to achieve the protection of people, structures, the environment, and significant infrastructure in Pondera County while facilitating new opportunities for pre-disaster mitigation funding and cooperation.

### 1.1.2.1 National Fire Plan

The goals of this Community Wildfire Protection Plan include:

- 1. Improve Fire Prevention and Suppression
- 2. Reduce Hazardous Fuels
- 3. Restore Fire-Adapted Ecosystems
- 4. Promote Community Assistance

Its three guiding principles are:

- 1. Priority setting that emphasizes the protection of communities and other high-priority watersheds at-risk.
- 2. Collaboration among governments and broadly representative stakeholders
- 3. Accountability through performance measures and monitoring for results.

This Community Wildfire Protection Plan fulfills the National Fire Plan's 10-Year Comprehensive Strategy. The projects and activities recommended under this plan are in addition to other Federal, state, and private / corporate forest and rangeland management activities. The implementation plan does not alter, diminish, or expand the existing jurisdiction, statutory and regulatory responsibilities and authorities or budget processes of participating Federal, State, and tribal agencies.

By endorsing this implementation plan, all signed parties agree that reducing the threat of wildland fire to people, communities, and ecosystems will require:

• Firefighter and public safety continuing as the highest priority.

- A sustained, long-term and cost-effective investment of resources by all public and private parties, recognizing overall budget parameters affecting Federal, State, Tribal, and local governments.
- A unified effort to implement the collaborative framework called for in the Strategy in a manner that ensures timely decisions at each level.
- Accountability for measuring and monitoring performance and outcomes, and a commitment to factoring findings into future decision making activities.
- The achievement of national goals through action at the local level with particular attention on the unique needs of cross-boundary efforts and the importance of funding on-the-ground activities.
- Communities and individuals in the wildland-urban interface to initiate personal stewardship and volunteer actions that will reduce wildland fire risks.
- Management activities, both in the wildland-urban interface and in at-risk areas across the broader landscape.
- Active forestland and rangeland management, including thinning that produces commercial or pre-commercial products, biomass removal and utilization, prescribed fire and other fuels reduction tools to simultaneously meet long-term ecological, economic, and community objectives.

The National Fire Plan identifies a three-tiered organization structure including 1) the local level, 2) state/regional and tribal level, and 3) the national level. This plan adheres to the collaboration and outcomes consistent with a local level plan. Local level collaboration involves participants with direct responsibility for management decisions affecting public and/or private land and resources, fire protection responsibilities, or good working knowledge and interest in local resources. Participants in this planning process include Tribal representatives, local representatives from Federal and State agencies, local governments, landowners and other stakeholders, and community-based groups with a demonstrated commitment to achieving the strategy's four goals. Existing resource advisory committees, watershed councils, or other collaborative entities may serve to achieve coordination at this level. Local involvement, expected to be broadly representative, is a primary source of planning, project prioritization, and resource allocation and coordination at the local level. The role of the private citizen is not to be underestimated, as their input and contribution to all phases of risk assessments, mitigation activities, and project implementation is greatly facilitated by their involvement.

### 1.1.2.1.1 Montana's Endorsement of the National Fire Plan

In May 2002, Montana Governor Martz, as a member of the Western Governors' Association, helped develop the *10-Year Comprehensive Strategy* and an implementation plan, titled *A Collaborative Approach for Reducing Wildland Fire Risks to Communities and the Environment*. With the Western Governors' Association endorsement of the Implementation plan, Montana adopted the national implementation plan as its own.

NFP funding to the states occurs under the community assistance point and is made available through the USFS, state, and private forestry programs. DNRC has responsibility for delivery of these programs on state-owned and private lands in Montana. NFP funding can also come directly from Department of Interior agencies.

The DNRC NFP Program is implemented primarily within the Forestry Division's Fire and Aviation Management Bureau (FAMB) and Service Forestry Bureau (SFB). The National Fire

Plan is delivered, wherever appropriate, through existing state and private forestry programs. These programs are:

- County Cooperative Fire Program (FAMB)
- State Fire Assistance Program (FAMB)
- Private Forestry Assistance Program (SFB)
- Stewardship Program (SFB)

The Volunteer and Rural Fire Assistance (VFA/RFA) Program provides assistance to county fire agencies for equipment, training, and fire prevention materials. Adding National Fire Plan funding resulted in a grant program with more money than ever before. Again in 2003, the Department of the Interior agencies (FWS, BIA, & BLM) contributed their budgeted Rural Fire Assistance Program dollars to be combined with the Volunteer Fire Assistance funds granted by the USDA Forest Service. The total assistance available in Montana exceeded \$1.1 million in 2003. DNRC and its partners were recognized with the Ben Franklin Award, given by the Forest Service annually to one state for excellence in delivering these programs.

### 1.1.2.2 Northern Rockies Coordinating Group

The Northern Rockies Coordination Group (NRCG) was established to provide an interagency approach to wildland fire management and all-risk support on all land ownerships within the States of Montana, North Dakota, northern Idaho, and a small portion of South Dakota and Wyoming. NRCG is made up of representatives from the Montana Fire Warden's Association, Montana Disaster and Emergency Services Division, Montana Department of Natural Resources and Conservation, Idaho Department of Lands, North Dakota Forest Service, Bureau of Land Management, National Park Service, Bureau of Indian Affairs, Fish and Wildlife Service, Forest Service, Montana Fire Chief's Association, and Montana Sheriff's and Peace Officer's Association. The purpose of NRCG is to further interagency cooperation, communications, coordination, and to provide interagency fire management direction and all-risk support for the Northern Rockies Geographic Area.

### 1.1.2.2.1 County Wildland Fire Interagency Planning Committee

Each County within the state has been requested to write a Community Wildfire Protection Plan. These plans should contain at least the following five elements:

- 1) Documentation of the process used to develop the mitigation plan. How the plan was developed, who was involved and how the public was involved.
- 2) A risk assessment to identify vulnerabilities to wildfire in the wildland-urban interface (WUI).
- 3) A prioritized mitigation strategy that addresses each of the risks. Examples of these strategies could be: training for fire departments, public education, hazardous fuel treatments, equipment, communications, additional planning, new facilities, infrastructure improvements, code and/or ordinance revision, volunteer efforts, evacuation plans, etc.
- 4) A process for maintenance of the plan which will include monitoring and evaluation of mitigation activities
- 5) Documentation that the plan has been formally adopted by the involved agencies.

This five-element plan is an abbreviated version of the FEMA mitigation plan and will be an amendment to the Pondera County Pre Disaster Mitigation Plan. To develop these plans each

county should bring together the following individuals, as appropriate for each county, to make up the County Wildland Fire Interagency Planning Committee. It is important that this group has representation from agencies with wildland fire suppression responsibilities such as:

- County Commissioners (Lead)
- Local Fire Chiefs
- Montana Department of Natural Resources and Conservation representative
- USDA Forest Service representative
- USDI Bureau of Land Management representative
- US Fish and Wildlife representative
- Bureau of Indian Affairs
- Local Tribal leaders
- Division of Disaster and Emergency Services
- LEPC Chairperson
- Resource Conservation and Development representative
- State Fish and Game representative
- Interested citizens and community leaders as appropriate
- Other officials as appropriate

### 1.1.2.3 National Association of State Foresters

### 1.1.2.3.1 Identifying and Prioritizing Communities at Risk

This plan is written with the intent to provide the information necessary for decision makers (elected officials) to make informed decisions in order to prioritize projects across the entire county. These decisions may be made from within the Board of Commissioners, or through the recommendations of ad hoc groups tasked with making prioritized lists of projects. It is not necessary to rank projects numerically, although that is one approach, rather it may be possible to rank them categorically (high priority set, medium priority set, and so forth) and still accomplish the goals and objectives set forth in this planning document.

The following was prepared by the National Association of State Foresters (NASF), June 27, 2003, and is included here as a reference for the identification of prioritizing treatments between communities.

**<u>Purpose</u>**: To provide national, uniform guidance for implementing the provisions of the "Collaborative Fuels Treatment" MOU, and to satisfy the requirements of Task e, Goal 4 of the Implementation Plan for the 10-Year Comprehensive Strategy.

**Intent:** The intent is to establish broad, nationally compatible standards for identifying and prioritizing communities at risk, while allowing for maximum flexibility at the state and regional level. Three basic premises are:

- Include all lands and all ownerships.
- Use a collaborative process that is consistent with the complexity of land ownership patterns, resource management issues, and the number of interested stakeholders.
- Set priorities by evaluating projects, not by ranking communities.

The National Association of State Foresters (NASF) set forth the following guidelines in the Final Draft Concept Paper; Communities at Risk, December 2, 2002.

<u>Task:</u> Develop a definition for "communities at risk" and a process for prioritizing them, per the Implementation Plan for the 10-Year Comprehensive Strategy (Goal 4.e.). In addition, this

definition will form the foundation for the NASF commitment to annually identify priority fuels reduction and ecosystem restoration projects in the proposed MOU with the federal agencies (section C.2 (b)).

### 1.1.2.3.2 Conceptual Approach

- 1. NASF fully supports the definition of the Wildland Urban Interface (WUI) previously published in the Federal Register. Further, proximity to federal lands should not be a consideration. The WUI is a set of conditions that exists on, or near, areas of wildland fuels nation-wide, regardless of land ownership.
- 2. Communities at risk (or, alternately, landscapes of similar risk) should be identified on a state-by-state basis with the involvement of all agencies with wildland fire protection responsibilities: state, local, tribal, and federal.
- 3. It is neither reasonable nor feasible to attempt to prioritize communities on a rank order basis. Rather, communities (or landscapes) should be sorted into three, broad categories or zones of risk: high, medium, and low. Each state, in collaboration with its local partners, will develop the specific criteria it will use to sort communities or landscapes into the three categories. NASF recommends using the publication "Wildland/Urban Interface Fire Hazard Assessment Methodology" developed by the National Wildland/Urban Interface Fire Protection Program (circa 1998) as a reference guide. (This program, which has since evolved into the Firewise Program, is under the oversight of the National Wildfire Coordinating Group (NWCG)). At minimum, states should consider the following factors when assessing the relative degree of exposure each community (landscape) faces.
  - **Risk:** Using historic fire occurrence records and other factors, assess the anticipated probability of a wildfire ignition.
  - **Hazard:** Assess the fuel conditions surrounding the community using a methodology such as fire condition class, or [other] process.
  - Values Protected: Evaluate the human values associated with the community or landscape, such as homes, businesses, and community infrastructure (e.g. water systems, utilities, transportation systems, critical care facilities, schools, manufacturing and industrial sites, and high value commercial timber lands).
  - **Protection Capabilities:** Assess the wildland fire protection capabilities of the agencies and local fire departments with jurisdiction.
- 4. Prioritize by project not by community. Annually prioritize projects within each state using the collaborative process defined in the national, interagency MOU "For the Development of a Collaborative Fuels Treatment Program". Assign the highest priorities to projects that will provide the greatest benefits either on the landscape or to communities. Attempt to properly sequence treatments on the landscape by working first around and within communities, and then moving further out into the surrounding landscape. This will require:
  - First, focus on the zone of highest overall risk but consider projects in all zones. Identify a set of projects that will effectively reduce the level of risk to communities within the zone.
  - Second, determine the community's willingness and readiness to actively participate in an identified project.

- Third, determine the willingness and ability of the owner of the surrounding land to undertake, and maintain, a complementary project.
- Last, set priorities by looking for projects that best meet the three criteria above. It is
  important to note that projects with the greatest potential to reduce risk to
  communities and the landscape may not be those in the highest risk zone,
  particularly if either the community or the surrounding landowner is not willing or able
  to actively participate.
- 5. It is important, and necessary, that we be able to demonstrate a level of accomplishment that justifies to Congress the value of continuing the current level of appropriations for the National Fire Plan. Although appealing to appropriators and others, it is not likely that many communities (if any) will ever be removed from the list of communities at risk. Even after treatment, all communities will remain at some, albeit reduced, level of risk. However, by using a science-based system for measuring relative risk, we can likely show that, after treatment (or a series of treatments); communities are at "reduced risk".

Similarly, scattered, individual homes that complete projects to create defensible space could be "counted" as "households at reduced risk". This would be a way to report progress in reducing risk to scattered homes in areas of low priority for large-scale fuels treatment projects.

Using the concept described above, the NASF believes it is possible to accurately assess the relative risk that communities face from wildland fire. Recognizing that the condition of the vegetation (fuel) on the landscape is dynamic, assessments and re-assessments must be done on a state-by-state basis, using a process that allows for the integration of local knowledge, conditions, and circumstances, with science-based national guidelines. We must remember that it is not only important to lower the risk to communities, but once the risk has been reduced, to maintain those communities at a reduced risk.

Further, it is essential that both the assessment process and the prioritization of projects be done collaboratively, with all local agencies with fire protection jurisdiction – federal, state, local, and tribal – taking an active role.

### 1.1.2.4 Healthy Forests Restoration Act

On December 3, 2003, President Bush signed into law the Healthy Forests Restoration Act of 2003 to reduce the threat of destructive wildfires while upholding environmental standards and encouraging early public input during review and planning processes. The legislation is based on sound science and helps further the President's Healthy Forests Initiative pledge to care for America's forests and rangelands, reduce the risk of catastrophic fire to communities, help save the lives of firefighters and citizens, and protect threatened and endangered species.

Among other things the Healthy Forests Restoration Act (HFRA):

- Strengthens public participation in developing high priority projects;
- Reduces the complexity of environmental analysis allowing federal land agencies to use the best science available to actively manage land under their protection;
- Creates a pre-decisional objections process encouraging early public participation in project planning; and
- Issues clear guidance for court action challenging HFRA projects.

The Pondera County Community Wildfire Protection Plan is developed to adhere to the principles of the HFRA while providing recommendations consistent with the policy document

which should assist the federal land management agencies (US Forest Service and Bureau of Land Management) with implementing wildfire mitigation projects in Pondera County that incorporate public involvement and the input from a wide spectrum of fire and emergency services providers in the region.

## **1.1.3 Local Guidelines and Integration with Other Efforts**

### 1.1.3.1 Pondera County Fire Mitigation Planning Effort and Philosophy

The goals of this planning process include the integration of the National Fire Plan, the Western Governors Association Implementation Strategy, the Healthy Forests Restoration Act, and the requirements of FEMA for a countywide Community Wildfire Protection Plan, a component of the County's Pre-Disaster Mitigation Plan. This effort will utilize the best and most appropriate science from all partners, the integration of local and regional knowledge about wildfire risks and fire behavior, while meeting the needs of local citizens, the regional economy, the significance of this region to the rest of Montana and the Inland West.

### 1.1.3.1.1 Mission Statement

To make Pondera County residents, communities, state agencies, local governments, and businesses less vulnerable to the negative effects of wildland fires through the effective administration of wildfire hazard mitigation grant programs, hazard risk assessments, wise and efficient fuels treatments, and a coordinated approach to mitigation policy through federal, state, regional, and local planning efforts. Our combined prioritization will be the protection of people, structures, infrastructure, and unique ecosystems that contribute to our way of life and the sustainability of the local and regional economy.

### 1.1.3.1.2 Vision Statement

Institutionalize and promote a countywide wildfire hazard mitigation ethic through leadership, professionalism, and excellence, leading the way to a safe, sustainable Pondera County

### 1.1.3.1.3 Goals

- To reduce the area of WUI land burned and losses experienced because of wildfires where these fires threaten communities in the wildland-urban interface
- Prioritize the protection of people, structures, infrastructure, and unique ecosystems that contribute to our way of life and the sustainability of the local and regional economy
- To provide a plan that will not diminish the private property rights of landowners in Pondera County
- Educate communities about the unique challenges of wildfire in the wildland-urban interface (WUI)
- Establish mitigation priorities and develop mitigation strategies in Pondera County
- Strategically locate and plan fuel reduction projects
- Provide recommendations for alternative treatment methods, such as modifying brush stand density, herbicide treatments, fuel reduction techniques, and disposal or removal of treated vegetation.
- Meet or exceed the requirements of the National Fire Plan and FEMA for a County level Community Wildfire Protection Plan

### 1.1.3.2 Pondera County Pre-Disaster Mitigation Plan

The effects from natural and man-made hazards directly impact the safety and well being of Pondera County residents. Historically, drought, floods, severe summer thunderstorms producing hail and tornadoes, harsh winter storms with extreme cold and blizzards, wildfires, windstorms, volcanic ashfall and hazardous material spills have all occurred. Although few of these hazards can be eliminated, the effects from them can be mitigated.

Many groups and individuals contributed to development of the Pondera County Pre-Disaster Mitigation Plan. The DES Coordinators for Pondera, Glacier, Toole and Liberty Counties, functioning as a steering committee, provided significant guidance and support in all aspects of plan development. The National Weather Service provided historic newspaper accounts of severe weather events and other weather data. Some of the maps included in the plan were provided by the Montana State Library. Numerous elected officials, city and county personnel, and local communities participated in the planning process and contributed significantly to the Pre-Disaster Mitigation Plan's development.





# Presented by **STAHLY ENGINEERING & ASSOCIATES**

3530 Centennial Drive Helena, MT 59601 (406) 442-8594